To provide greater flexibility in the management and use of Council's property portfolio, Council is proposing all its 'community' land holdings be classified as 'operational' lands. The legislative requirements set down for the administration of community lands are onerous, restrictive and result in additional cost and resource burden for Council. This additional cost does not translate into improved community or service delivery outcomes but rather curtails Council's capacity to manage its lands efficiently. The reclassification of this land will ensure it can continue to be used and managed for the purpose for which it was acquired, or to enable the lease or disposal of the land. Currently Council has not identified any of the properties for disposal.

. .

Property Demographics	
1. Address of Property	10 Debra Anne Dr BATEAU BAY NSW 2261
2. Land Area (Square Metres)	11590 m2
3. Deposited Plan (DP) No.	Lot 7234 DP 812773
4. Certificate of Title / Torrens Numbers	Folio Identifier 7234/812773
5. Plan of Management (POM) Reference	Nil
6. Land Dedicated Under EP&A Act s.94	Yes
7. Council Resolution Required for s.94 Acquisitions	Nil
8. Acquisition Conditions	Nil
9. Discharges - LGA s.30 Impediments	Yes
10. Current Use	Public Reserve
11. Proposed Use	Public Reserve
12. Current Zone: Wyong Shire Council LEP 2013	R1 General Residential
13. Aerial Image	Included - Attached
14. Zoning Map LEP 2013	Included - Attached
15. Certificate of Title	Can be viewed upon request, the information in the Certificate of Title is contained in this document.
Compliance with DoP Note PN09-003 - Check List	
16. Reason (Overall) for Change of Classifications	The reclassification of Council's community landholdings is in accordance with Council's Property Strategy which is built upon ensuring adequate and well maintained property infrastructure is available for core Council services. A sustainable property portfolio will meet the diverse needs of the community whilst generating an on-going commercial revenue stream for Council which can be reinvested into improved property assets which are aligned with future service delivery needs.
17. Current Classification	Community
18. Proposed New Classification	Operational
19. Specific Reason for Reclassification	Public Reserve
20. Council's Ownership	Yes
21. Council's Interest in the Land	Fee Simple
22. Acquisition Details	Dedicated in Deposited Plan 812773 as Public Reserve
23. Reason for Acquisition	Public Reserve
24. Agreements Over the Land	No
25. Identification of Gain or Loss from Reclassification	Nil
26. Identify Asset Management Objectives	Council's Property Strategy sets a framework to ensure existing assets are aligned with service delivery objectives and asset use is optimised to reduce cost and improve efficiency. Any divestment of surplus and non-performing assets will provide Council with additional capital for reinvestment into improved property assets aligned with future service delivery needs.
27. Identify any Agreement for Sale or Lease of Land	No
28. Relevant Plan Making Matters Under EP&A Act	All relevant matters including zoning and current and proposed use are included
29. Copy of Practice Note Department of Planning PN09-003	Included – attached to Planning Proposal.
30. Definition of Public Land Check List	 "public land" means any land (including a public reserve) vested in or under the control of the council, but does not include: (a) a public road, or (b) land to which the Crown Lands Act 1989 applies, or (c) a common, or (d) land subject to the Trustees of Schools of Arts Enabling Act 1902, or (e) a regional park under the National Parks and Wildlife Act 1974.
31. Definition of Public Reserve Check List	"public reserve" means: (a) a public park, or (b) any land conveyed or transferred to the council under section 340A of the

Local Government Act 1919 , or

(c) any land dedicated or taken to be dedicated as a public reserve under section 340C or 340D of the Local Government Act 1919, or

(d) any land dedicated or taken to be dedicated under section 49 or 50, or (e) any land vested in the council, and declared to be a public reserve, under section 37AAA of the Crown Lands Consolidation Act 1913, or

(f) any land vested in the council, and declared to be a public reserve, under section 76 of the Crown Lands Act 1989 , or

(g) a Crown reserve that is dedicated or reserved:

(i) for public recreation or for a public cemetery, or

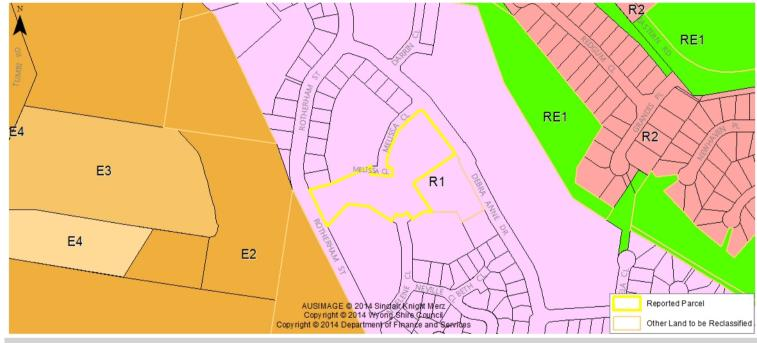
(ii) for a purpose that is declared to be a purpose that falls within the scope of this definition by means of an order published in the Gazette by the Minister administering the Crown Lands Act 1989,

being a Crown reserve in respect of which a council has been appointed as manager of a reserve trust for the reserve or for which no reserve trust has been established, or

(h) land declared to be a public reserve and placed under the control of a council under section 52 of the State Roads Act 1986 , or

(i) land dedicated as a public reserve and placed under the control of a council under section 159 of the Roads Act 1993

Zoning Map 2013 LEP



Aerial Image



Property Demographics	
1. Address of Property	10 Newhaven Place BATEAU BAY NSW 2261
2. Land Area (Square Metres)	21020 m2
3. Deposited Plan (DP) No.	Lot 16 DP 260201
4. Certificate of Title / Torrens Numbers	Lot 16/260201 being Vol 14153 Fol 88
5. Plan of Management (POM) Reference	Plan of Management No 5 for Sportsgrounds, Parks and General Community Use
6. Land Dedicated Under EP&A Act s.94	Yes
7. Council Resolution Required for s.94 Acquisitions	Nil
8. Acquisition Conditions	Nil
9. Discharges - LGA s.30 Impediments	Yes
10. Current Use	Water mains
11. Proposed Use	Water mains
12. Current Zone: Wyong Shire Council LEP 2013	RE1 Public Recreation
13. Aerial Image	Included - Attached
14. Zoning Map LEP 2013	Included - Attached
15. Certificate of Title	Can be viewed upon request, the information in the Certificate of Title is contained in this document.
Compliance with DoP Note PN09-003 - Check List	
16. Reason (Overall) for Change of Classifications	The reclassification of Council's community landholdings is in accordance with Council's Property Strategy which is built upon ensuring adequate and well maintained property infrastructure is available for core Council services. A sustainable property portfolio will meet the diverse needs of the community whilst generating an on-going commercial revenue stream for Council which can be reinvested into improved property assets which are aligned with future service delivery needs.
17. Current Classification	Community
18. Proposed New Classification	Operational
19. Specific Reason for Reclassification	Public Reserve
20. Council's Ownership	Yes
21. Council's Interest in the Land	Fee Simple
22. Acquisition Details	Created in Deposited Plan 260201 as Public Reserve
23. Reason for Acquisition	Public Reserve
24. Agreements Over the Land	No
25. Identification of Gain or Loss from Reclassification	Nil
26. Identify Asset Management Objectives	Council's Property Strategy sets a framework to ensure existing assets are aligned with service delivery objectives and asset use is optimised to reduce cost and improve efficiency. Any divestment of surplus and non-performing assets will provide Council with additional capital for reinvestment into improved property assets aligned with future service delivery needs.
27. Identify any Agreement for Sale or Lease of Land	No
28. Relevant Plan Making Matters Under EP&A Act	All relevant matters including zoning and current and proposed use are included
29. Copy of Practice Note Department of Planning PN09-003	Included – attached to Planning Proposal.
30. Definition of Public Land Check List	 "public land" means any land (including a public reserve) vested in or under the control of the council, but does not include: (a) a public road, or (b) land to which the Crown Lands Act 1989 applies, or (c) a common, or (d) land subject to the Trustees of Schools of Arts Enabling Act 1902, or (e) a regional park under the National Parks and Wildlife Act 1974.
31. Definition of Public Reserve Check List	"public reserve" means: (a) a public park, or

(c) any land dedicated or taken to be dedicated as a public reserve under section 340C or 340D of the Local Government Act 1919, or

(d) any land dedicated or taken to be dedicated under section 49 or 50, or (e) any land vested in the council, and declared to be a public reserve, under section 37AAA of the Crown Lands Consolidation Act 1913, or

(f) any land vested in the council, and declared to be a public reserve, under section 76 of the Crown Lands Act 1989 , or

(g) a Crown reserve that is dedicated or reserved:

(i) for public recreation or for a public cemetery, or

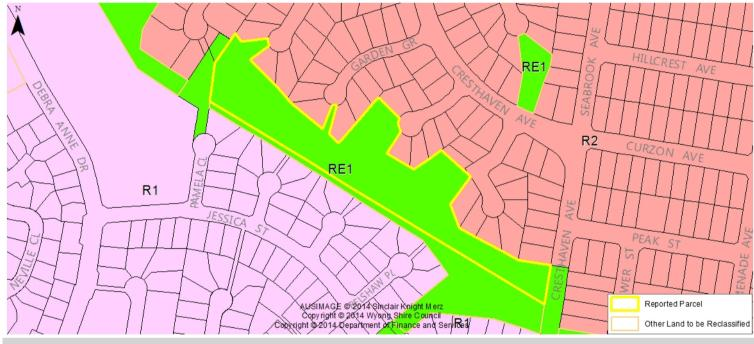
(ii) for a purpose that is declared to be a purpose that falls within the scope of this definition by means of an order published in the Gazette by the Minister administering the Crown Lands Act 1989,

being a Crown reserve in respect of which a council has been appointed as manager of a reserve trust for the reserve or for which no reserve trust has been established, or

(h) land declared to be a public reserve and placed under the control of a council under section 52 of the State Roads Act 1986 , or

(i) land dedicated as a public reserve and placed under the control of a council under section 159 of the Roads Act 1993

Zoning Map 2013 LEP





1. Address of Property 215W Cerubaren Avenue 21. Land Area (Square Metres) 5558 m2 2. Land Area (Square Metres) 5558 m2 3. Deposited Plan (DP) No. Los 347 DP 78773 4. Certificate of Tile / Torrens Numbers 9207787473 5. Plan of Management (POM) Melenence Plan of Management No. 5 Contamunity Use 6. Land Decknoted Under FRAA Act. 384 No 7. Concord Rescription Required for s 94 Acquisitons Content in a plan of subdivision 787737 8. Acquisition Conditions Ni 9. Decharge - LGA. 320 Empediments Yes 10. Current Use Infrastructure 11. Proposed Use Infrastructure 12. Current Zone, Wyong Shire Council LEP 2013 RE1 Public Recreation 13. Certificate of Title Contend Rescription (Moudeel - Attached) 14. Zoning Map LEP 2013 Includeel - Attached 15. Certificate of Title Concoll Rescription (Moudeel - Attached) 16. Scaffacter of Title Concoll Rescription (Moudeel - Attached) 17. Current Classification Concoll Rescription (Moudeel - Attached) 18. Appender Classification Concoll Rescription (Moudeel - Attached) 17. Current Classification Concoll Rescription (Moudeel - Attached) 18. Proposed New Classification Operational 19. Specific Reason for Reclassification		
BATEAU AV NSW 2263 Land Ares (Guarte Metrics) SSS m2 J. Deposited Plan (DP) No. Lot 3/D P 787/73 L. Carditacte of Title / Torrers Numbers J47/787/3 Plan of Management No 5 Community Use No L. Land Area (Carde Under EPA AK 154) No T. Council Besolution Required for s-94 Acquisitions Created in a plan of subdivision 787/173 Acquisition Conditions Nil JD. Outrent Use Infrastructure L1 Proposed Use Infrastructure L2 Current Zone: Wyong Shire Council LEP 2013 RE1 Public Recreation L3. Areial Image Included - Attached L4 Zoning Map LEP 2013 Included - Attached L5. Certificate of Title Council's Property protocol will mean the information in the Certificate of Title is council's community landholdings is in accordance with a subtable for council services A subtable is property infrastructure is wailable for council workers. L7. Current Classification Cornel's Property protofol will mean the diverse means of council workers. L7. Current Classification Council's Property protofol will mean the diverse means of council workers. L7. Current Classification Community L8. Proposed New Classification Council's Property	Property Demographics	
3. Deposited Plun (DP) No. Lot 347 DP 787473 4. Certificate of Title / Torreso Numbers 347/787735 9. Plun of Management (PDN) Returesce Plun of Management No 5 Community Use 6. Land Dedicated Under EPAA Act 5.94 No 7. Councel Resolution Required for s-94 Acquisitions Created in a plan of subdivision 787473 8. Acquisition Canditions Nil 9. Discharge - LGA x30 Impairments Yes 10. Current Use Infrastructure 11. Proposed Use Infrastructure 2. Current Zone Wyong Shire Council LEP 2013 RE1 Public Recention 13. Aerial Image Included - Attached 14. Zoning Map LEP 2013 Included - Attached 15. Certificate of Title Council X community landholdings is in accordance with Council's formation in the Certificate of Title is contacted in this document. 16. Reason (Overall) for Change of Classifications The realessification of Council's community landholdings is in accordance with Council's Property Strategy which is built upon encoung adaptive and well while an an environ end provide in the source of the terms on any while generating an on-poing commercial meeting adaptive and well while an environ end provide in the source of the terms on any while generating an on-poing commercial meeting adaptive and well while an environ end provide property assets which are aligned with future service delivery needs. 17. Current Classification Gommunity 18. Propoted New Classification Functional Operations	1. Address of Property	
4. Certificate of Thie / Torrens Numbers 54/787473 5. Plan of Management (POM) Reference Plan of Management No 5 Community Use 6. Lond Decknews (Mude (PSA Act 3.94 No 7. Council Resolution Required for s.94 Acquisitions Created in a plan of subdivision 787473 8. Acquisition Conditions Nil 9. Dickrappes - LGA S.30 Impediments Yes 10. Current Use Infrastructure 11. Proposed Use Infrastructure 12. Current Zone: Wyong Shire Council LEP 2013 RL1 Public Recreation 13. Aerial Image Included - Attached 14. Zoning Map LEP 2013 Included - Attached 15. Certificate of Title Conte Attached 16. Groupper Motor PM00-003 - Check Ltst The reclassification of Council's community landholdings is in accordance with Council's Property Strategy which is built upon ensuing adquate and well maintained property infrastructure is available for core: Council service. A sustainable property findstructure is available for core: Council service. A sustainable property prostific service and envire council service. A sustainable property prostific service and envire council service. A sustainable property prostific service and envire analyse which are aligned with future service delivery nects. 17. Current Classification Community 18. Proposed New Classification Community 19. Specific Reason for Reclassification Community 19. Specific Reason for Reclassification No	2. Land Area (Square Metres)	5558 m2
5. Plan of Management (POM) Reference Plan of Management No 5 Community Use 6. Land Deckaned Under ER&A Acts 34 No 7. Council Resolution Required for 5.94 Acquisitions Created in a plan of subdivision 787473 8. Acquisition Conditions Nil 9. Dickinges - LSA s.30 Impediments Yes 10. Current Use Infrastructure 11. Ournert Use Infrastructure 12. Current Zone: Wyong Shire Council LEP 2013 RL1 Public Recreation 13. Aerial Image Included - Attached 14. Zoning Map LEP 2013 Included - Attached 15. Certificate of Title Contrained in this document. Compliance with DoP Note PN09-003 - Check List 16. Reason (Overall) for Change of Classifications The relassification of Council' community landholdings is in accordance with Council's Popperty profitol with are aligned with that are aligned with that are aligned with that are aligned with future service delivery needs. 17. Current Classification Council's Popperty profitol with are aligned with future service delivery needs. 18. Proposed New Classification Proposed Proved Proved property assets with with are aligned with future service delivery needs. 19. Specific Reason for Acquisition Proposed Proved property strategy with and aligned with future service delivery needs. 19. Specific Reason for Acquisition Proposed Proved Proved Proved property assets with other a service delivery needs. <	3. Deposited Plan (DP) No.	Lot 347 DP 787473
6. Land Decicaed Under EP8A Act s.94 No 7. Council Resolution Required for s.94 Acquisitions Created in a plan of subdivision 787473 8. Acquisition Conditions Nil 9. Diskings: -LSA s.30 Impediments Yes 10. Current Use Infrastructure 11. Proposed Use Infrastructure 12. Current Zone: Wyong Shire Council LEP 2013 REI Public Recreation 13. Aerial Image Included - Attached 14. Zoning Map LEP 2013 Included - Attached 15. Certificate of Title Can be viewed upon request, the information in the Certificate of Title is contained in this document. Compliance with DoP Note PN09-003 - Check List The reclassification of Council's community indholdings is in accordance with Council's Property Strategy which is built upon call services. A sustainable property inforsity on council services. A sustainable property profilo will meet the diverse needs of the community whild generating an on-going commercial revence stream of Council services. A sustainable property partification of Council Science in the council service ad livery needs. 17. Current Classification Community 18. Proposed New Classification Functional Operational of subdivision 787473 18. Proposed New Classification Infrastructure 21. Council's Ownership Yes 22. Ac	4. Certificate of Title / Torrens Numbers	347/787473
7. Council Resolution Required for s.94 Acquisitions Created in a plan of subdivision 787473 8. Acquisition Conditions NII 9. Dischargus - IGA s.30 Impediments Yes 10. Current Ue Infrastructure 11. Proposed Use Infrastructure 12. Current Zone: Wyong Shire Council LEP 2013 RE1 Public Recreation 13. Acrial Image Included - Attached 14. Zoning Map LEP 2013 Included - Attached 15. Certificate of Title Con be viewed upon request, the information in the Certificate of Title is contained in this document. Compliance with DoP Nate PN09-003 - Check List The reclassification of Council's Propenty Strategy which is built upon emouring adequate and well maintained property infrastructure is available for core: Council services. A sustainable property profision with a term emouring adequate and well maintained property infrastructure is available for core: Council services. A sustainable property acression with are aligned with future event classification 17. Current Classification Community 18. Proponde New Classification Community 19. Specific Reason for Reclassification Practional Operations of Subdivision 787473 18. Proposed New Classification Infrastructure 21. Council's Noneship Yes 22. Acquisition Details	5. Plan of Management (POM) Reference	Plan of Management No 5 Community Use
8. Acquisition Conditions Nil 9. Dicknapse - LGA s.30 Impediments Yes 10. Current Use Infrastructure 11. Proposed Use Infrastructure 12. Current Zone: Wyong Shire Council LEP 2013 RE1 Public Recreation 13. Aerial Image Included - Attached 14. Zoning Map LEP 2013 Included - Attached 15. Certificate of Title Can be viewed upon request, the information in the Certificate of Title is contained in this document. Conclusion of Council's community landholdings is in accordance with Council's Property Strategy which is built upon ensuing adequire and wall maintained property infrastructure is available for core Council screek. A statianable property portfolio will meet the devise needs of the community will geneme and no Council with the constraint of Council with screek. A statianable property portfolio will meet the devises needs of the community will specific Reason for Reclassification 17. Current Classification Operational Operations of Council will meet the auton of Council with can be reinvested into improved property instature and wall gene with future service adievery needs. 17. Current Classification Functional Operations of Council will meet the auton of Council will meet the auton of Council will weet the service adievery needs. 18. Proposed New Classification Functional Operations of Council 19. Specific Reason for Reclassification Functional Operations of Council 20. Council's Ownership Yes 21. Council's Intereat in the Land </td <td>6. Land Dedicated Under EP&A Act s.94</td> <td>No</td>	6. Land Dedicated Under EP&A Act s.94	No
9. Discharges - LGA s.30 Impediments Yes 10. Current Use Infrastructure 11. Proposed Use Infrastructure 12. Current Zone: Wyong Shire Council LEP 2013 RE1 Public Recreation 13. Aerial Image Included - Attached 14. Zoning Map LEP 2013 Included - Attached 15. Certificate of Title Contained in this document. Compliance with DOP Note PN09-003 - Check List The neclassification of Council's community landholdings is in accordance with Council's Property Strategy which is built yon ensuring adequate and well maintained property portfolio will meet the devises needs of the community whilt generating an on-going commercial revenue strain for Council with service delivery needs. 17. Current Classification Community 18. Proposed New Classification Purctional Operations of Council 19. Specific Resons for Reclassification Purctional Operations of Council 20. Council's Ownership Yes 21. Council's Interest in the Land Fee Simple 22. Reson for Acquisition Devised Property Strategy sets a framework to ensure existing assets are aligned with service delivery objectives and asset use is optimised to reduce cost and improve efficiency. Any divestment of supply supply assets are aligned with service delivery objectives and asset use is optimised to reduce cost and improve efficiency. Any divestment of supply assets a	7. Council Resolution Required for s.94 Acquisitions	Created in a plan of subdivision 787473
10. Current Use Infrastructure 11. Proposed Use Infrastructure 12. Current Zone: Wyong Shire Council LEP 2013 RE1 Public Recreation 13. Aerial Image Included - Attached 14. Zoning Map LEP 2013 Included - Attached 15. Certificate of Title Can be viewed upon request, the information in the Certificate of Title is contained in this document. Compliance with DoP Note PN05-003 - Check List 16. Reason (Overall) for Change of Classifications The reclassification of Council's community landholdings is in accordance with Council's Property Strategy which is built upon ensuring adequate and well maintained property portrategy which is built upon ensuring adequate and well maintained property infrastructure is available for core Council evenue stream for Council which can be reinvested into improved property assets which are aligned with future service delivery needs. 17. Current Classification Community 18. Proposed New Classification Prectional 19. Specific Reason for Reclassification Fee Simple 21. Council's Interest in the Land Fee Simple 22. Acquisition Details Created in Deposited Plan of subdivision 787473 23. Reason for Acquisition Infrastructure 24. Agreements Over the Land No 25. Identification of Gain or Loss from Reclassification Nil <td>8. Acquisition Conditions</td> <td>Nil</td>	8. Acquisition Conditions	Nil
11 Proposed Use Infrastructure 12. Current Zone: Wyong Shire Council LEP 2013 RE1 Public Recreation 13. Aerial Image Included - Attached 14. Zoning Map LEP 2013 Included - Attached 15. Certificate of Title Can be viewed upon request, the information in the Certificate of Title is contained in this document. Compliance with DoP Note PN09-003 - Check List The reclassification of Council's community landholdings is in accordance with Council's Property Strategy which is built upon ensuing adequate and well maintained property infrastructure is available for core Council services. A sustainable property partfairstructure is available for core Council services. A sustainable property partfairstructure is available for core Council services. A sustainable property partfairstructure is available for core Council services. A sustainable property partfairstructure is available for core Council services. A sustainable property partfairstructure is available for core Council services. A sustainable property partfairstructure is available for core Council services. A sustainable property partfairstructure is available for core Council services. A sustainable property partfairstructure is available for core Council services. A sustainable property partfairstructure is available for core Council services. A sustainable property partfairstructure is available for core Council services. A sustainable property partfairstructure is available for core Council services. A sustainable property partfairstructure is available for core Council services. A sustainable property partfairstructure is available for core Council services. A sustainable property partfairstructure is available for core Council sevices. A sustainable property partfairstructu	9. Discharges - LGA s.30 Impediments	Yes
12. Current Zone: Wyong Shire Council LEP 2013 RE1 Public Recreation 13. Aerial Image Included - Attached 14. Zoning Map LEP 2013 Included - Attached 15. Certificate of Title Can be viewed upon request, the information in the Certificate of Title is contained in this document. Compliance with DoP Note PN09-003 - Check List The reclassification of Council's community landholdings is in accordance with Council's Property Strategy which is built upon ensuing adequate and well maintained property inforstructure is available for core Council services. A sustainable property portfolio will mean terms for Council white, can be reinvested into improved property assets which are aligned with future service delivery needs. 17. Current Classification Community 18. Proposed New Classification Operational Operations of Council 20. Council's Ownership Yes 21. Council's Interest in the Land Fee Simple 22. Council's Interest in the Land Fee Simple 23. General's Asset from Reclassification No 24. Substitution Oetails Council's Property Strategy sets a framework to ensure existing assets are aligned with future service delivery objectives and asset use is optimised to reduce cost and improve efficiency. Any divers and on- performing assets are aligned with future service delivery needs. 25. Identification of Gain or Lass from Reclassification Ni 26. Council's Property Strat	10. Current Use	Infrastructure
13. Aerial Image Included - Attached 14. Zoning Map LEP 2013 Included - Attached 15. Certificate of Title Can be viewed upon request, the information in the Certificate of Title is contained in this document. Compliance with DoP Note PN09-003 - Check List 16. Reason (Overall) for Change of Classifications The reclassification of Council's community landholdings is in accordance with Council's Property Strategy which is built upon ensuring adequate and well maintained property profilo will meet the diverse needs of the community whilst generating an on-going commercial revenue stream for Council services. A sustainable property profilo will meet the diverse needs of the community whilst generating an on-going commercial revenue stream for Council services. A sustainable property profilo will meet the diverse needs of the community whilst generational 19. Specific Reason for Reclassification Community 20. Council's Nomership Yes 21. Council's Interest in the Land Fee Simple 22. Acquisition Created in Deposited Plan of subdivision 787473 23. Reason for Acquisition Infrastructure 24. Agreements Over the Land No 25. Identify Asset Management Objectives Council's Property Strategy sets a framework to ensure existing assets are aligned with service delivery objectives and asset use is optimised to reduce actor and improve efficiency. Ary divestment of anon-performing assets will provide Council with additional of subdivising assets are includeed </td <td>11. Proposed Use</td> <td>Infrastructure</td>	11. Proposed Use	Infrastructure
14. Zoning Map LEP 2013 Included - Attached 15. Certificate of Title Can be viewed upon request, the information in the Certificate of Title is contained in this document. Compliance with DoP Note PN09-003 - Check List The reclassification of Council's Community landholdings is in accordance with Council's Property Strategy which is built upon ensuing adequate and well maintained property infrastructure is available for core Council services. A sustainable property portfolio will reserve use strang for Council which Council's Property Dortfolio will reserve use strang for Council which Council's Community whilst generating an on-oging commercial revenue strang for Council which can be reinvested into improved property assets which are aligned with future service delivery needs. 17. Current Classification Community 18. Proposed New Classification Functional Operations of Council 20. Council's Interest in the Land Fee Simple 21. Council's Interest in the Land Fee Simple 22. Acquisition Details Created in Deposited Plan of subdivision 787473 23. Reason for Acquisitication Nil 24. Agreements Over the Land No 25. Identify Asset Management Objectives Council's Property Strategy sets a framework to ensure existing assets are aligned with future service delivery needs. 27. Identify any Agreement for Sale or Lease of Land No 28. Relevant Plan Making Matters Under EP&RA Act All relevant matters incl	12. Current Zone: Wyong Shire Council LEP 2013	RE1 Public Recreation
15. Certificate of Title Can be viewed upon request, the information in the Certificate of Title is contained in this document. Compliance with DoP Note PN09-003 - Check List 16. Reason (Overall) for Change of Classifications The reclassification of Council's community landholdings is in accordance with Council's Property Strategy which is built upon ensuring adequate and well maintained property portfolio this built upon ensuring adequate and well maintained property portfolio an on-going commercial revenue stratem for Council which future service delivery needs. 17. Current Classification Community 18. Proposed New Classification Operational 20. Council's Ownership Yes 21. Council's Interest in the Land Created in Deposited Plan of subdivision 787473 22. Acquisition Infrastructure 23. Reason for Acquisition No 24. Agreements Over the Land No 25. Identification of Gain or Loss from Reclassification Nil 26. Identify Asset Management Objectives Council's Property Strategy sets a framework to ensure existing assets are aligned with service delivery needs. 27. Identify any Agreement for Sale or Lease of Land No 28. Relevant Plan Making Matters Under EP&AAct All relevant matters including zoning and current and proposel. 29. Opy of Practice Note Department of Planning PN09-003 Includeed – attached to	13. Aerial Image	Included - Attached
contained in this document. Compliance with DoP Note PN09-003 - Check List 16. Reason (Overall) for Change of Classifications The reclassification of Council's community landholdings is in accordance with Council's Property Strategy which is built upon ensuring adequate and well maintained property infrastructure is available for core Council weivices. A suitable property infrastructure is available for core Council which can be reinvested link improved property assets which are aligned with future service delivery needs. 17. Current Classification Community 18. Proposed New Classification Operational 19. Specific Reason for Reclassification Functional Operations of Council 20. Council's Ownership Yes 21. Council's Interest in the Land Fee Simple 22. Acquisition Details Created in Deposited Plan of subdivision 787473 23. Reason for Acquisition No 24. Agreements Over the Land No 25. Identify Asset Management Objectives Council's Property Strategy sets a framework to ensure existing assets are aligned with service delivery objectives and asset use is optimised to reduce and improve difficury. Any divestment of subdus and on-performing assets will provide Council with duttional capital for reinvestment into improved property assets aligned with future service delivery needs. 27. Identify any Agreement for Sale or Lease of Land No 28. Relevant Plan Making Matters Under FP&A Act	14. Zoning Map LEP 2013	Included - Attached
16. Reason (Overall) for Change of Classifications The reclassification of Council's community landholdings is in accordance with Council's Property Strategy which is built upon ensuring adequate and well maintained property infrastructure is available for core Council services. A sustainable property infrastructure is available for core Council services. A sustainable property protection will meet the diverse needs of the community which is generating an on-going commercial revenue stran for Council which can be reinvested into improved property assets which are aligned with future service delivery needs. 17. Current Classification Community 18. Proposed New Classification Punctional Operational 19. Specific Reason for Reclassification Functional Operations of Council 20. Council's Ownership Yes 21. Council's Interest in the Land Fee Simple 22. Acquisition Details Created in Deposited Plan of subdivision 787473 23. Reason for Acquisition Infrastructure 24. Agreements Over the Land No 25. Identification of Gain or Loss from Reclassification Nil 26. Identify Asset Management Objectives Council's Property Strategy sets a framework to ensure existing assets are aligned with sorice delivery objectives and asset use is optimised to reduce cost and improve efficiency. Any divestment into timproved property assets aligned with sorice delivery objectives and asset use is optimised to reduce cost and improve efficiency. Any divestment and proposed use are includeed	15. Certificate of Title	
Summary and a set of the serve Check ListCouncil's Property Strategy which is built upon ensuring adequate and well maintained property portfolio will meet the diverse needs of the community whilst generating an on-going commercial revenue stream for Council which service delivery needs.17. Current ClassificationCommunity18. Proposed New ClassificationOperational Operations of Council19. Specific Reason for ReclassificationYes20. Council's OwnershipYes21. Council's Interest in the LandFee Simple22. Acquisition DetailsCreated in Deposited Plan of subdivision 78747323. Reason for AcquisitionInfrastructure24. Agreements Over the LandNo25. Identification of Gain or Loss from ReclassificationNil26. Identify Asset Management ObjectivesCouncil's Property Strategy sets a framework to ensure existing assets are aligned with service delivery objectives and asset use is optimised to reduce cost at improve difficiency. Any divestment of supplus and non-performing assets will prove difficiency. Any divestment of supplus and non-performing assets will prove difficiency. Any divestment of supplus and non-performing assets will prove difficiency. Any divestment of supplus and non-performing assets will prove difficiency. Any divestment of supplus and non-performing assets will included29. Definition of Public Land Check ListNo20. Definition of Public Land Check List"public reserve" means:21. Definition of Public Reserve Check List"public reserve" means:	Compliance with DoP Note PN09-003 - Check List	
B. Proposed New Classification Operational 19. Specific Reason for Reclassification Functional Operations of Council 20. Council's Ownership Yes 21. Council's Interest in the Land Fee Simple 22. Acquisition Details Created in Deposited Plan of subdivision 787473 23. Reason for Acquisition Infrastructure 24. Agreements Over the Land No 25. Identification of Gain or Loss from Reclassification Nil 26. Identify Asset Management Objectives Council's Property Strategy sets a framework to ensure existing assets are aligned with service delivery objectives and asset use is optimised to reduce cost and improve efficiency. Any divestment of surplus and non-performing assets will provide Council with additional capital for reinvestment into improved property assets aligned with service delivery needs. 27. Identify any Agreement for Sale or Lease of Land No 28. Relevant Plan Making Matters Under EP&A Act All relevant matters including zoning and current and proposed use are included 29. Copy of Practice Note Department of Planning PN09-003 Included – attached to Planning Proposal. 30. Definition of Public Land Check List "public Iand" means any land (including a public reserve) vested in or under the control of the council, but does not include: (a) a public road, or (b) and to which the Crown Lands Act 1989 applies, or (c) a commo	16. Reason (Overall) for Change of Classifications	Council's Property Strategy which is built upon ensuring adequate and well maintained property infrastructure is available for core Council services. A sustainable property portfolio will meet the diverse needs of the community whilst generating an on-going commercial revenue stream for Council which can be reinvested into improved property assets which are aligned with future
19. Specific Reason for Reclassification Functional Operations of Council 20. Council's Ownership Yes 21. Council's Interest in the Land Fee Simple 22. Acquisition Details Created in Deposited Plan of subdivision 787473 23. Reason for Acquisition Infrastructure 24. Agreements Over the Land No 25. Identification of Gain or Loss from Reclassification Nil 26. Identify Asset Management Objectives Council's Property Strategy sets a framework to ensure existing assets are aligned with service delivery objectives and asset use is optimised to reduce cost and improve efficiency. Any divestment of surplus and non-performing assets will provide Council with additional capital for reinvestment into improved property assets aligned with future service delivery needs. 27. Identify any Agreement for Sale or Lease of Land No 28. Relevant Plan Making Matters Under EP&A Act All relevant matters including zoning and current and proposed use are included 29. Copy of Practice Note Department of Planning PN09-003 Included – attached to Planning Proposal. 30. Definition of Public Land Check List "public land" means any land (including a public reserve) vested in or under the control of the council, but does not include: (a) a public road, or (b) aregional park under the National Parks and Wildlife Act 1974. 31. Definition of Public Reserve Check List "public reserve" means:	17. Current Classification	Community
20. Council's Ownership Yes 21. Council's Interest in the Land Fee Simple 22. Acquisition Details Created in Deposited Plan of subdivision 787473 23. Reason for Acquisition Infrastructure 24. Agreements Over the Land No 25. Identification of Gain or Loss from Reclassification Nil 26. Identify Asset Management Objectives Council's Property Strategy sets a framework to ensure existing assets are aligned with service delivery objectives and asset use is optimised to reduce cost and improve efficiency. Any divestment of surplus and non-performing assets will provide Council with additional capital for reinvestment into improved property assets aligned with future service delivery needs. 27. Identify any Agreement for Sale or Lease of Land No 28. Relevant Plan Making Matters Under EP&A Act All relevant matters including zoning and current and proposed use are included 29. Copy of Practice Note Department of Planning PN09-003 Included – attached to Planning Proposal. 30. Definition of Public Land Check List "public land" means any land (including a public reserve) vested in or under the control of the council, but does not include: (a) apublic road, or (b) land to which the Crown Lands Act 1989 applies, or (c) a common, or (18. Proposed New Classification	Operational
21. Council's Interest in the LandFee Simple22. Acquisition DetailsCreated in Deposited Plan of subdivision 78747323. Reason for AcquisitionInfrastructure24. Agreements Over the LandNo25. Identification of Gain or Loss from ReclassificationNil26. Identify Asset Management ObjectivesCouncil's Property Strategy sets a framework to ensure existing assets are aligned with service delivery objectives and asset use is optimised to reduce cost and improve efficiency. Any divestment of surplus and non-performing assets will provide Council with additional capital for reinvestment into improved property assets aligned with future service delivery objectives and asset use is optimised to reduce cost and improve efficiency. Any divestment of surplus and non-performing assets will provide Council with additional capital for reinvestment into improved property assets aligned with future service delivery objectives and asset use is optimised.27. Identify any Agreement for Sale or Lease of LandNo28. Relevant Plan Making Matters Under EP&A ActAll relevant matters including zoning and current and proposed use are included29. Copy of Practice Note Department of Planning PN09-003Included – attached to Planning Proposal.30. Definition of Public Land Check List"public rado, or (b) land to which the Crown Lands Act 1989 applies, or (c) a crownon, or (b) land to which the Crown Lands Act 1989 applies, or (c) a crownon, or (d) land subject to the Trustees of Schools of Arts Enabling Act 1902, or (e) a regional park under the National Parks and Wildlife Act 1974.31. Definition of Public Reserve Check List"public reserve" means:	19. Specific Reason for Reclassification	Functional Operations of Council
22. Acquisition Details Created in Deposited Plan of subdivision 787473 23. Reason for Acquisition Infrastructure 24. Agreements Over the Land No 25. Identification of Gain or Loss from Reclassification Nil 26. Identify Asset Management Objectives Council's Property Strategy sets a framework to ensure existing assets are aligned with service delivery objectives and asset use is optimised to reduce cost and improve efficiency. Any divestment of surplus and non-performing assets will provide Council with additional capital for reinvestment into improve d property assets aligned with future service delivery needs. 27. Identify any Agreement for Sale or Lease of Land No 28. Relevant Plan Making Matters Under EP&A Act All relevant matters including zoning and current and proposed use are included 29. Copy of Practice Note Department of Planning PN09-003 Included – attached to Planning Proposal. 30. Definition of Public Land Check List "public Iand" means any land (including a public reserve) vested in or under the control of the council, but does not include: (a) a public road, or (b) land to which the Crown Lands Act 1989 applies, or (c) a common, or (c) a common, or (c) a aroma, or (c) and owich the Crown Lands Act 1989 applies, or (c) a regional park under the National Parks and Wildlife Act 1974. 31. Definition of Public Reserve Check List "public reserve" means:	20. Council's Ownership	Yes
23. Reason for Acquisition Infrastructure 24. Agreements Over the Land No 25. Identification of Gain or Loss from Reclassification Nil 26. Identify Asset Management Objectives Concil's Property Strategy sets a framework to ensure existing assets are aligned with service delivery objectives and asset use is optimised to reduce cost and improve efficiency. Any divestment of surplus and non-performing assets will provide Council with additional capital for reinvestment into improved property assets aligned with future service delivery needs. 27. Identify any Agreement for Sale or Lease of Land No 28. Relevant Plan Making Matters Under EP&A Act All relevant matters including zoning and current and proposed use are included 29. Copy of Practice Note Department of Planning PN09-003 Included – attached to Planning Proposal. 30. Definition of Public Land Check List "public land" means any land (including a public reserve) vested in or under the control of the council, but does not include: (a) a public read, or (b) land to which the Crown Lands Act 1989 applies, or (c) a common, or (d) land subject to the Trustees of Schools of Arts Enabling Act 1902, or (e) a regional park under the National Parks and Wildlife Act 1974. 31. Definition of Public Reserve Check List "public reserve" means:	21. Council's Interest in the Land	Fee Simple
24. Agreements Over the Land No 25. Identification of Gain or Loss from Reclassification Nil 26. Identify Asset Management Objectives Council's Property Strategy sets a framework to ensure existing assets are aligned with service delivery objectives and asset use is optimised to reduce cost and improve efficiency. Any divestment of surplus and non-performing assets will provide Council with additional capital for reinvestment into improved property assets aligned with future service delivery needs. 27. Identify any Agreement for Sale or Lease of Land No 28. Relevant Plan Making Matters Under EP&A Act All relevant matters including zoning and current and proposed use are included 29. Copy of Practice Note Department of Planning PN09-003 Included – attached to Planning Proposal. 30. Definition of Public Land Check List "public read, or (b) land to which the Crown Lands Act 1989 applies, or (c) a common, or (d) land subject to the Trustees of Schools of Arts Enabling Act 1902, or (e) a regional park under the National Parks and Wildlife Act 1974. 31. Definition of Public Reserve Check List "public reserve" means:	22. Acquisition Details	Created in Deposited Plan of subdivision 787473
25. Identification of Gain or Loss from Reclassification Nil 26. Identify Asset Management Objectives Council's Property Strategy sets a framework to ensure existing assets are aligned with service delivery objectives and asset use is optimised to reduce cost and improve efficiency. Any divestment of surplus and non-performing assets will provide Council with additional capital for reinvestment into improved property assets aligned with future service delivery needs. 27. Identify any Agreement for Sale or Lease of Land No 28. Relevant Plan Making Matters Under EP&A Act All relevant matters including zoning and current and proposed use are included 29. Copy of Practice Note Department of Planning PN09-003 Included – attached to Planning Proposal. 30. Definition of Public Land Check List "public land" means any land (including a public reserve) vested in or under the control of the council, but does not include: (a) a public road, or (b) land to which the Crown Lands Act 1989 applies, or (c) a common, or (d) land subject to the Trustees of Schools of Arts Enabling Act 1902, or (e) a regional park under the National Parks and Wildlife Act 1974. 	23. Reason for Acquisition	Infrastructure
26. Identify Asset Management ObjectivesCouncil's Property Strategy sets a framework to ensure existing assets are aligned with service delivery objectives and asset use is optimised to reduce cost and improve efficiency. Any divestment of surplus and non-performing assets will provide Council with additional capital for reinvestment into improved property assets aligned with future service delivery needs.27. Identify any Agreement for Sale or Lease of LandNo28. Relevant Plan Making Matters Under EP&A ActAll relevant matters including zoning and current and proposed use are included29. Copy of Practice Note Department of Planning PN09-003Included – attached to Planning Proposal.30. Definition of Public Land Check List"public land" means any land (including a public reserve) vested in or under the control of the council, but does not include: (a) a public road, or (b) land to which the Crown Lands Act 1989 applies, or (c) a common, or (d) land subject to the Trustees of Schools of Arts Enabling Act 1902, or (e) a regional park under the National Parks and Wildlife Act 1974.31. Definition of Public Reserve Check List"public reserve" means:	24. Agreements Over the Land	No
aligned with service delivery objectives and asset use is optimised to reduce cost and improve efficiency. Any divestment of surplus and non-performing assets will provide Council with additional capital for reinvestment into improved property assets aligned with future service delivery needs.27. Identify any Agreement for Sale or Lease of LandNo28. Relevant Plan Making Matters Under EP&A ActAll relevant matters including zoning and current and proposed use are included29. Copy of Practice Note Department of Planning PN09-003Included – attached to Planning Proposal.30. Definition of Public Land Check List"public land" means any land (including a public reserve) vested in or under the control of the council, but does not include: (a) a public road, or (b) land to which the Crown Lands Act 1989 applies, or (c) a common, or (d) land subject to the Trustees of Schools of Arts Enabling Act 1902, or (e) a regional park under the National Parks and Wildlife Act 1974.31. Definition of Public Reserve Check List"public reserve" means:	25. Identification of Gain or Loss from Reclassification	Nil
28. Relevant Plan Making Matters Under EP&A Act All relevant matters including zoning and current and proposed use are included 29. Copy of Practice Note Department of Planning PN09-003 Included – attached to Planning Proposal. 30. Definition of Public Land Check List "public land" means any land (including a public reserve) vested in or under the control of the council, but does not include: (a) a public road, or (b) land to which the Crown Lands Act 1989 applies, or (c) a common, or (d) land subject to the Trustees of Schools of Arts Enabling Act 1902, or (e) a regional park under the National Parks and Wildlife Act 1974. 31. Definition of Public Reserve Check List	26. Identify Asset Management Objectives	aligned with service delivery objectives and asset use is optimised to reduce cost and improve efficiency. Any divestment of surplus and non-performing assets will provide Council with additional capital for reinvestment into
included29. Copy of Practice Note Department of Planning PN09-003Included – attached to Planning Proposal.30. Definition of Public Land Check List"public land" means any land (including a public reserve) vested in or under the control of the council, but does not include: (a) a public road, or (b) land to which the Crown Lands Act 1989 applies, or (c) a common, or (d) land subject to the Trustees of Schools of Arts Enabling Act 1902, or (e) a regional park under the National Parks and Wildlife Act 1974.31. Definition of Public Reserve Check List"public reserve" means:	27. Identify any Agreement for Sale or Lease of Land	No
30. Definition of Public Land Check List "public land" means any land (including a public reserve) vested in or under the control of the council, but does not include: (a) a public road, or (b) land to which the Crown Lands Act 1989 applies, or (c) a common, or (d) land subject to the Trustees of Schools of Arts Enabling Act 1902, or (e) a regional park under the National Parks and Wildlife Act 1974. "public reserve" means:	28. Relevant Plan Making Matters Under EP&A Act	• • • · · ·
the control of the council, but does not include: (a) a public road, or (b) land to which the Crown Lands Act 1989 applies, or (c) a common, or (d) land subject to the Trustees of Schools of Arts Enabling Act 1902, or (e) a regional park under the National Parks and Wildlife Act 1974. 31. Definition of Public Reserve Check List	29. Copy of Practice Note Department of Planning PN09-003	Included – attached to Planning Proposal.
	30. Definition of Public Land Check List	the control of the council, but does not include: (a) a public road, or (b) land to which the Crown Lands Act 1989 applies, or (c) a common, or (d) land subject to the Trustees of Schools of Arts Enabling Act 1902, or
	31. Definition of Public Reserve Check List	

(c) any land dedicated or taken to be dedicated as a public reserve under section 340C or 340D of the Local Government Act 1919, or

(d) any land dedicated or taken to be dedicated under section 49 or 50, or (e) any land vested in the council, and declared to be a public reserve, under section 37AAA of the Crown Lands Consolidation Act 1913, or

(f) any land vested in the council, and declared to be a public reserve, under section 76 of the Crown Lands Act 1989 , or

(g) a Crown reserve that is dedicated or reserved:

(i) for public recreation or for a public cemetery, or

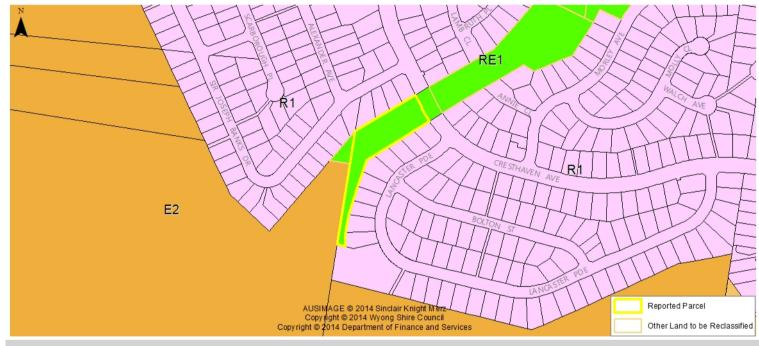
(ii) for a purpose that is declared to be a purpose that falls within the scope of this definition by means of an order published in the Gazette by the Minister administering the Crown Lands Act 1989,

being a Crown reserve in respect of which a council has been appointed as manager of a reserve trust for the reserve or for which no reserve trust has been established, or

(h) land declared to be a public reserve and placed under the control of a council under section 52 of the State Roads Act 1986 , or

(i) land dedicated as a public reserve and placed under the control of a council under section 159 of the Roads Act 1993

Zoning Map 2013 LEP



Aerial Image



Property Demographics	
1. Address of Property	127W Cresthaven Avenue BATEAU BAY NSW 2261
2. Land Area (Square Metres)	8524 m2
3. Deposited Plan (DP) No.	Lot 110 DP 712623
4. Certificate of Title / Torrens Numbers	Lot 110 contained in Folio Identifier 110/712623
5. Plan of Management (POM) Reference	Plan of Management No 5 for Sportsgrounds, Parks and General Community Use.
6. Land Dedicated Under EP&A Act s.94	Yes
7. Council Resolution Required for s.94 Acquisitions	Nil
8. Acquisition Conditions	Nil
9. Discharges - LGA s.30 Impediments	Yes
10. Current Use	Vacant land
11. Proposed Use	Vacant Land
12. Current Zone: Wyong Shire Council LEP 2013	RE1 Public Recreation
13. Aerial Image	Included - Attached
14. Zoning Map LEP 2013	Included - Attached
15. Certificate of Title	Can be viewed upon request, the information in the Certificate of Title is contained in this document.
Compliance with DoP Note PN09-003 - Check List	
16. Reason (Overall) for Change of Classifications	The reclassification of Council's community landholdings is in accordance with Council's Property Strategy which is built upon ensuring adequate and well maintained property infrastructure is available for core Council services. A sustainable property portfolio will meet the diverse needs of the community whilst generating an on-going commercial revenue stream for Council which can be reinvested into improved property assets which are aligned with future service delivery needs.
17. Current Classification	Community
18. Proposed New Classification	Operational
19. Specific Reason for Reclassification	Public Reserve
20. Council's Ownership	Yes
21. Council's Interest in the Land	Fee Simple
22. Acquisition Details	Created in Deposited Plan 712623 as Public Reserve
23. Reason for Acquisition	Vacant Land, water
24. Agreements Over the Land	No
25. Identification of Gain or Loss from Reclassification	Nil
26. Identify Asset Management Objectives	Council's Property Strategy sets a framework to ensure existing assets are aligned with service delivery objectives and asset use is optimised to reduce cost and improve efficiency. Any divestment of surplus and non-performing assets will provide Council with additional capital for reinvestment into improved property assets aligned with future service delivery needs.
27. Identify any Agreement for Sale or Lease of Land	No
28. Relevant Plan Making Matters Under EP&A Act	All relevant matters including zoning and current and proposed use are included
29. Copy of Practice Note Department of Planning PN09-003	Included – attached to Planning Proposal.
30. Definition of Public Land Check List	 "public land" means any land (including a public reserve) vested in or under the control of the council, but does not include: (a) a public road, or (b) land to which the Crown Lands Act 1989 applies, or (c) a common, or (d) land subject to the Trustees of Schools of Arts Enabling Act 1902, or (e) a regional park under the National Parks and Wildlife Act 1974.
31. Definition of Public Reserve Check List	"public reserve" means: (a) a public park, or

(c) any land dedicated or taken to be dedicated as a public reserve under section 340C or 340D of the Local Government Act 1919, or

(d) any land dedicated or taken to be dedicated under section 49 or 50, or (e) any land vested in the council, and declared to be a public reserve, under section 37AAA of the Crown Lands Consolidation Act 1913, or

(f) any land vested in the council, and declared to be a public reserve, under section 76 of the Crown Lands Act 1989 , or

(g) a Crown reserve that is dedicated or reserved:

(i) for public recreation or for a public cemetery, or

(ii) for a purpose that is declared to be a purpose that falls within the scope of this definition by means of an order published in the Gazette by the Minister administering the Crown Lands Act 1989,

being a Crown reserve in respect of which a council has been appointed as manager of a reserve trust for the reserve or for which no reserve trust has been established, or

(h) land declared to be a public reserve and placed under the control of a council under section 52 of the State Roads Act 1986 , or

(i) land dedicated as a public reserve and placed under the control of a council under section 159 of the Roads Act 1993

Zoning Map 2013 LEP





Property Demographics	
1. Address of Property	16W Morley Avenue BATEAU BAY NSW 2261
2. Land Area (Square Metres)	8667 m2
3. Deposited Plan (DP) No.	Lot 42 DP 786699
4. Certificate of Title / Torrens Numbers	F/I 42/786699
5. Plan of Management (POM) Reference	Plan of Management No. 10 for Natural Areas
6. Land Dedicated Under EP&A Act s.94	No
7. Council Resolution Required for s.94 Acquisitions	Nil
8. Acquisition Conditions	Nil
9. Discharges - LGA s.30 Impediments	No
10. Current Use	Vacant Land
11. Proposed Use	Vacant Land
12. Current Zone: Wyong Shire Council LEP 2013	RE1 Public Recreation
13. Aerial Image	Included - Attached
14. Zoning Map LEP 2013	Included - Attached
15. Certificate of Title	Can be viewed upon request, the information in the Certificate of Title is contained in this document.
Compliance with DoP Note PN09-003 - Check List	
16. Reason (Overall) for Change of Classifications	The reclassification of Council's community landholdings is in accordance with Council's Property Strategy which is built upon ensuring adequate and well maintained property infrastructure is available for core Council services. A sustainable property portfolio will meet the diverse needs of the community whilst generating an on-going commercial revenue stream for Council which can be reinvested into improved property assets which are aligned with future service delivery needs.
17. Current Classification	Community
18. Proposed New Classification	Operational
19. Specific Reason for Reclassification	
20. Council's Ownership	Yes
21. Council's Interest in the Land	Fee Simple
22. Acquisition Details	Transfer
23. Reason for Acquisition	Vacant Land
24. Agreements Over the Land	Yes - Easement
25. Identification of Gain or Loss from Reclassification	Nil
26. Identify Asset Management Objectives	Council's Property Strategy sets a framework to ensure existing assets are aligned with service delivery objectives and asset use is optimised to reduce cost and improve efficiency. Any divestment of surplus and non-performing assets will provide Council with additional capital for reinvestment into improved property assets aligned with future service delivery needs.
27. Identify any Agreement for Sale or Lease of Land	No
28. Relevant Plan Making Matters Under EP&A Act	All relevant matters including zoning and current and proposed use are included
29. Copy of Practice Note Department of Planning PN09-003	Included – attached to Planning Proposal.
30. Definition of Public Land Check List	"public land" means any land (including a public reserve) vested in or under the control of the council, but does not include: (a) a public road, or (b) land to which the Crown Lands Act 1989 applies, or (c) a common, or (d) land subject to the Trustees of Schools of Arts Enabling Act 1902, or (e) a regional park under the National Parks and Wildlife Act 1974.
31. Definition of Public Reserve Check List	"public reserve" means: (a) a public park, or (b) any land conveyed or transferred to the council under section 340A of the

Local Government Act 1919 , or

(c) any land dedicated or taken to be dedicated as a public reserve under section 340C or 340D of the Local Government Act 1919, or

(d) any land dedicated or taken to be dedicated under section 49 or 50, or (e) any land vested in the council, and declared to be a public reserve, under section 37AAA of the Crown Lands Consolidation Act 1913, or

(f) any land vested in the council, and declared to be a public reserve, under section 76 of the Crown Lands Act 1989 , or

(g) a Crown reserve that is dedicated or reserved:

(i) for public recreation or for a public cemetery, or

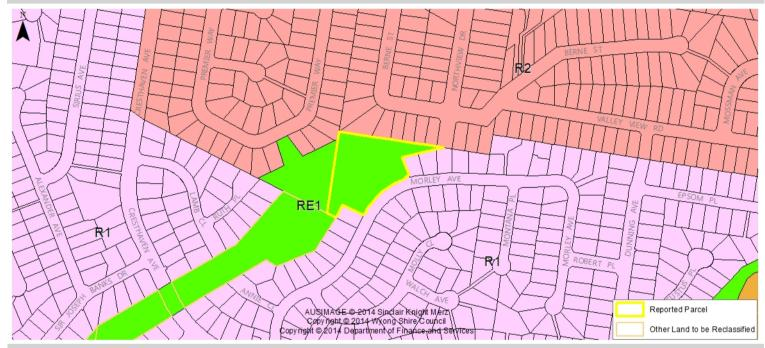
(ii) for a purpose that is declared to be a purpose that falls within the scope of this definition by means of an order published in the Gazette by the Minister administering the Crown Lands Act 1989,

being a Crown reserve in respect of which a council has been appointed as manager of a reserve trust for the reserve or for which no reserve trust has been established, or

(h) land declared to be a public reserve and placed under the control of a council under section 52 of the State Roads Act 1986 , or

(i) land dedicated as a public reserve and placed under the control of a council under section 159 of the Roads Act 1993

Zoning Map 2013 LEP





Property Demographics	
1. Address of Property	19W Promenade Avenue BATEAU BAY NSW 2261
2. Land Area (Square Metres)	12600 m2
3. Deposited Plan (DP) No.	Lot 150 DP 204305
4. Certificate of Title / Torrens Numbers	Lot 150/204305 being Vol 9168 Fol 130
5. Plan of Management (POM) Reference	Plan of Management No. 10 for Natural Areas
6. Land Dedicated Under EP&A Act s.94	Yes
7. Council Resolution Required for s.94 Acquisitions	Nil
8. Acquisition Conditions	Nil
9. Discharges - LGA s.30 Impediments	Yes
10. Current Use	Vacant Land
11. Proposed Use	Vacant Land
12. Current Zone: Wyong Shire Council LEP 2013	RE1 Public Recreation
13. Aerial Image	Included - Attached
14. Zoning Map LEP 2013	Included - Attached
15. Certificate of Title	Can be viewed upon request, the information in the Certificate of Title is contained in this document.
Compliance with DoP Note PN09-003 - Check List	
16. Reason (Overall) for Change of Classifications	The reclassification of Council's community landholdings is in accordance with Council's Property Strategy which is built upon ensuring adequate and well maintained property infrastructure is available for core Council services. A sustainable property portfolio will meet the diverse needs of the community whilst generating an on-going commercial revenue stream for Council which can be reinvested into improved property assets which are aligned with future service delivery needs.
17. Current Classification	Community
18. Proposed New Classification	Operational
19. Specific Reason for Reclassification	Vacant land not available for use by the public
20. Council's Ownership	Yes
21. Council's Interest in the Land	Fee Simple
22. Acquisition Details	Created in Deposited Plan 204305 as Public Garden and Recreation Space
23. Reason for Acquisition	Vacant Land
24. Agreements Over the Land	No
25. Identification of Gain or Loss from Reclassification	Nil
26. Identify Asset Management Objectives	Council's Property Strategy sets a framework to ensure existing assets are aligned with service delivery objectives and asset use is optimised to reduce cost and improve efficiency. Any divestment of surplus and non-performing assets will provide Council with additional capital for reinvestment into improved property assets aligned with future service delivery needs.
27. Identify any Agreement for Sale or Lease of Land	
28. Relevant Plan Making Matters Under EP&A Act	All relevant matters including zoning and current and proposed use are included
29. Copy of Practice Note Department of Planning PN09-003	Included – attached to Planning Proposal.
30. Definition of Public Land Check List	 "public land" means any land (including a public reserve) vested in or under the control of the council, but does not include: (a) a public road, or (b) land to which the Crown Lands Act 1989 applies, or (c) a common, or (d) land subject to the Trustees of Schools of Arts Enabling Act 1902, or (e) a regional park under the National Parks and Wildlife Act 1974.
31. Definition of Public Reserve Check List	"public reserve" means: (a) a public park, or (b) any land conveyed or transferred to the council under section 340A of the

Local Government Act 1919 , or

(c) any land dedicated or taken to be dedicated as a public reserve under section 340C or 340D of the Local Government Act 1919, or

(d) any land dedicated or taken to be dedicated under section 49 or 50, or (e) any land vested in the council, and declared to be a public reserve, under section 37AAA of the Crown Lands Consolidation Act 1913, or

(f) any land vested in the council, and declared to be a public reserve, under section 76 of the Crown Lands Act 1989 , or

(g) a Crown reserve that is dedicated or reserved:

(i) for public recreation or for a public cemetery, or

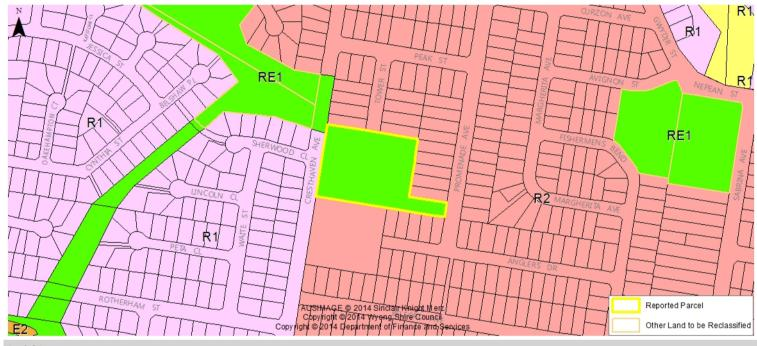
(ii) for a purpose that is declared to be a purpose that falls within the scope of this definition by means of an order published in the Gazette by the Minister administering the Crown Lands Act 1989,

being a Crown reserve in respect of which a council has been appointed as manager of a reserve trust for the reserve or for which no reserve trust has been established, or

(h) land declared to be a public reserve and placed under the control of a council under section 52 of the State Roads Act 1986 , or

(i) land dedicated as a public reserve and placed under the control of a council under section 159 of the Roads Act 1993

Zoning Map 2013 LEP





Property Demographics	
1. Address of Property	215W Cresthaven Avenue BATEAU BAY NSW 2261
2. Land Area (Square Metres)	601 m2
3. Deposited Plan (DP) No.	Lot 1 DP 1009684
4. Certificate of Title / Torrens Numbers	Folio Identifier 1/1009684
5. Plan of Management (POM) Reference	Plan of Management No. 10 for Natural Areas
6. Land Dedicated Under EP&A Act s.94	No
7. Council Resolution Required for s.94 Acquisitions	Nil
8. Acquisition Conditions	Nil
9. Discharges - LGA s.30 Impediments	No
10. Current Use	Vacant land
11. Proposed Use	Vacant land
12. Current Zone: Wyong Shire Council LEP 2013	RE1 Public Recreation
13. Aerial Image	Included - Attached
14. Zoning Map LEP 2013	Included - Attached
15. Certificate of Title	Can be viewed upon request, the information in the Certificate of Title is contained in this document.
Compliance with DoP Note PN09-003 - Check List	
16. Reason (Overall) for Change of Classifications	The reclassification of Council's community landholdings is in accordance with Council's Property Strategy which is built upon ensuring adequate and well maintained property infrastructure is available for core Council services. A sustainable property portfolio will meet the diverse needs of the community whilst generating an on-going commercial revenue stream for Council which can be reinvested into improved property assets which are aligned with future service delivery needs.
17. Current Classification	Community
18. Proposed New Classification	Operational
19. Specific Reason for Reclassification	Vacant land
20. Council's Ownership	Yes
21. Council's Interest in the Land	Fee Simple
22. Acquisition Details	Transfer
23. Reason for Acquisition	Bushland/Wetland
24. Agreements Over the Land	No
25. Identification of Gain or Loss from Reclassification	Nil
26. Identify Asset Management Objectives	Council's Property Strategy sets a framework to ensure existing assets are aligned with service delivery objectives and asset use is optimised to reduce cost and improve efficiency. Any divestment of surplus and non-performing assets will provide Council with additional capital for reinvestment into improved property assets aligned with future service delivery needs.
27. Identify any Agreement for Sale or Lease of Land	No
28. Relevant Plan Making Matters Under EP&A Act	All relevant matters including zoning and current and proposed use are included
29. Copy of Practice Note Department of Planning PN09-003	Included – attached to Planning Proposal.
30. Definition of Public Land Check List	"public land" means any land (including a public reserve) vested in or under the control of the council, but does not include: (a) a public road, or (b) land to which the Crown Lands Act 1989 applies, or (c) a common, or (d) land subject to the Trustees of Schools of Arts Enabling Act 1902, or (e) a regional park under the National Parks and Wildlife Act 1974.
31. Definition of Public Reserve Check List	"public reserve" means: (a) a public park, or (b) any land conveyed or transferred to the council under section 340A of the

Local Government Act 1919 , or

(c) any land dedicated or taken to be dedicated as a public reserve under section 340C or 340D of the Local Government Act 1919, or

(d) any land dedicated or taken to be dedicated under section 49 or 50, or (e) any land vested in the council, and declared to be a public reserve, under section 37AAA of the Crown Lands Consolidation Act 1913, or

(f) any land vested in the council, and declared to be a public reserve, under section 76 of the Crown Lands Act 1989 , or

(g) a Crown reserve that is dedicated or reserved:

(i) for public recreation or for a public cemetery, or

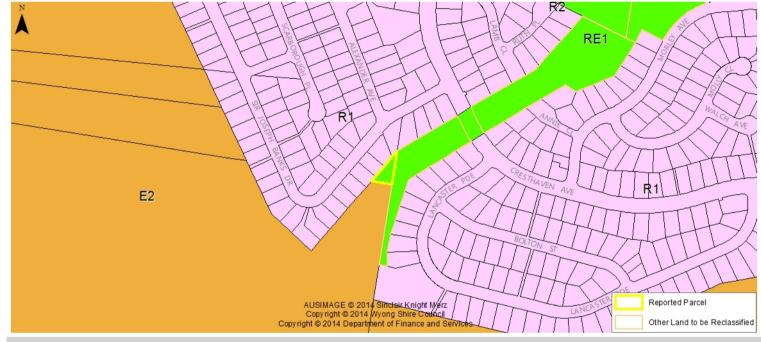
(ii) for a purpose that is declared to be a purpose that falls within the scope of this definition by means of an order published in the Gazette by the Minister administering the Crown Lands Act 1989,

being a Crown reserve in respect of which a council has been appointed as manager of a reserve trust for the reserve or for which no reserve trust has been established, or

(h) land declared to be a public reserve and placed under the control of a council under section 52 of the State Roads Act 1986 , or

(i) land dedicated as a public reserve and placed under the control of a council under section 159 of the Roads Act 1993

Zoning Map 2013 LEP



Aerial Image



Property Demographics	
1. Address of Property	23 Ventura Avenue BATEAU BAY NSW 2261
2. Land Area (Square Metres)	9858 m2
3. Deposited Plan (DP) No.	Lot 184 DP 24329
4. Certificate of Title / Torrens Numbers	Lot 184/24329 being Vol 7572 Fol 203
5. Plan of Management (POM) Reference	Plan of Management No. 5 for Sportsgrounds, Parks and General Community Use
6. Land Dedicated Under EP&A Act s.94	No
7. Council Resolution Required for s.94 Acquisitions	Nil
8. Acquisition Conditions	Nil
9. Discharges - LGA s.30 Impediments	Yes
10. Current Use	Drainage and Park
11. Proposed Use	Drainage and Park
12. Current Zone: Wyong Shire Council LEP 2013	RE1 Public Recreation
13. Aerial Image	Included - Attached
14. Zoning Map LEP 2013	Included - Attached
15. Certificate of Title	Can be viewed upon request, the information in the Certificate of Title is contained in this document.
Compliance with DoP Note PN09-003 - Check List	
16. Reason (Overall) for Change of Classifications	The reclassification of Council's community landholdings is in accordance with Council's Property Strategy which is built upon ensuring adequate and well maintained property infrastructure is available for core Council services. A sustainable property portfolio will meet the diverse needs of the community whilst generating an on-going commercial revenue stream for Council which can be reinvested into improved property assets which are aligned with future service delivery needs.
17. Current Classification	Community
18. Proposed New Classification	Operational
19. Specific Reason for Reclassification	Drainage and Park - funcitonal operation of Council
20. Council's Ownership	Yes
21. Council's Interest in the Land	Fee Simple
22. Acquisition Details	Transfer
23. Reason for Acquisition	Public Garden and Recreation Space
24. Agreements Over the Land	No
25. Identification of Gain or Loss from Reclassification	Nil
26. Identify Asset Management Objectives	Council's Property Strategy sets a framework to ensure existing assets are aligned with service delivery objectives and asset use is optimised to reduce cost and improve efficiency. Any divestment of surplus and non-performing assets will provide Council with additional capital for reinvestment into improved property assets aligned with future service delivery needs.
27. Identify any Agreement for Sale or Lease of Land	No
28. Relevant Plan Making Matters Under EP&A Act	All relevant matters including zoning and current and proposed use are included
29. Copy of Practice Note Department of Planning PN09-003	Included – attached to Planning Proposal.
30. Definition of Public Land Check List	"public land" means any land (including a public reserve) vested in or under the control of the council, but does not include: (a) a public road, or (b) land to which the Crown Lands Act 1989 applies, or (c) a common, or (d) land subject to the Trustees of Schools of Arts Enabling Act 1902, or (e) a regional park under the National Parks and Wildlife Act 1974.
31. Definition of Public Reserve Check List	"public reserve" means: (a) a public park, or

(c) any land dedicated or taken to be dedicated as a public reserve under section 340C or 340D of the Local Government Act 1919, or

(d) any land dedicated or taken to be dedicated under section 49 or 50, or (e) any land vested in the council, and declared to be a public reserve, under section 37AAA of the Crown Lands Consolidation Act 1913, or

(f) any land vested in the council, and declared to be a public reserve, under section 76 of the Crown Lands Act 1989 , or

(g) a Crown reserve that is dedicated or reserved:

(i) for public recreation or for a public cemetery, or

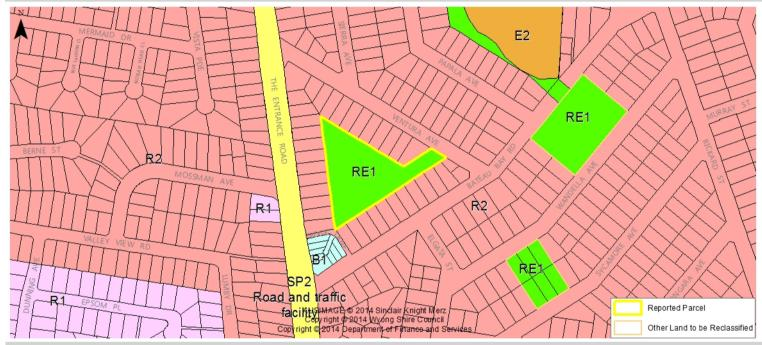
(ii) for a purpose that is declared to be a purpose that falls within the scope of this definition by means of an order published in the Gazette by the Minister administering the Crown Lands Act 1989,

being a Crown reserve in respect of which a council has been appointed as manager of a reserve trust for the reserve or for which no reserve trust has been established, or

(h) land declared to be a public reserve and placed under the control of a council under section 52 of the State Roads Act 1986 , or

(i) land dedicated as a public reserve and placed under the control of a council under section 159 of the Roads Act 1993

Zoning Map 2013 LEP





Property Demographics	
1. Address of Property	256W Cresthaven Avenue BATEAU BAY NSW 2261
2. Land Area (Square Metres)	10300 m2
3. Deposited Plan (DP) No.	Lot 66 DP 790532
4. Certificate of Title / Torrens Numbers	Folio Identifier 66/790532
5. Plan of Management (POM) Reference	Plan of Management No. 5 for Sportsgrounds, Parks and General Community Use
6. Land Dedicated Under EP&A Act s.94	No
7. Council Resolution Required for s.94 Acquisitions	Nil
8. Acquisition Conditions	Nil
9. Discharges - LGA s.30 Impediments	No
10. Current Use	Vacant Land
11. Proposed Use	Vacant Land
12. Current Zone: Wyong Shire Council LEP 2013	E2 Environmental Conservation
13. Aerial Image	Included - Attached
14. Zoning Map LEP 2013	Included - Attached
15. Certificate of Title	Can be viewed upon request, the information in the Certificate of Title is contained in this document.
Compliance with DoP Note PN09-003 - Check List	
16. Reason (Overall) for Change of Classifications	The reclassification of Council's community landholdings is in accordance with Council's Property Strategy which is built upon ensuring adequate and well maintained property infrastructure is available for core Council services. A sustainable property portfolio will meet the diverse needs of the community whilst generating an on-going commercial revenue stream for Council which can be reinvested into improved property assets which are aligned with future service delivery needs.
17. Current Classification	Community
18. Proposed New Classification	Operational
19. Specific Reason for Reclassification	Vacant Land
20. Council's Ownership	Yes
21. Council's Interest in the Land	Fee Simple
22. Acquisition Details	Transfer
23. Reason for Acquisition	Vacant Land
24. Agreements Over the Land	No
25. Identification of Gain or Loss from Reclassification	Nil
26. Identify Asset Management Objectives	Council's Property Strategy sets a framework to ensure existing assets are aligned with service delivery objectives and asset use is optimised to reduce cost and improve efficiency. Any divestment of surplus and non-performing assets will provide Council with additional capital for reinvestment into improved property assets aligned with future service delivery needs.
27. Identify any Agreement for Sale or Lease of Land	No
28. Relevant Plan Making Matters Under EP&A Act	All relevant matters including zoning and current and proposed use are included
29. Copy of Practice Note Department of Planning PN09-003	Included – attached to Planning Proposal.
30. Definition of Public Land Check List	"public land" means any land (including a public reserve) vested in or under the control of the council, but does not include: (a) a public road, or (b) land to which the Crown Lands Act 1989 applies, or (c) a common, or (d) land subject to the Trustees of Schools of Arts Enabling Act 1902, or (e) a regional park under the National Parks and Wildlife Act 1974.
31. Definition of Public Reserve Check List	"public reserve" means: (a) a public park, or

(c) any land dedicated or taken to be dedicated as a public reserve under section 340C or 340D of the Local Government Act 1919, or

(d) any land dedicated or taken to be dedicated under section 49 or 50, or (e) any land vested in the council, and declared to be a public reserve, under section 37AAA of the Crown Lands Consolidation Act 1913, or

(f) any land vested in the council, and declared to be a public reserve, under section 76 of the Crown Lands Act 1989 , or

(g) a Crown reserve that is dedicated or reserved:

(i) for public recreation or for a public cemetery, or

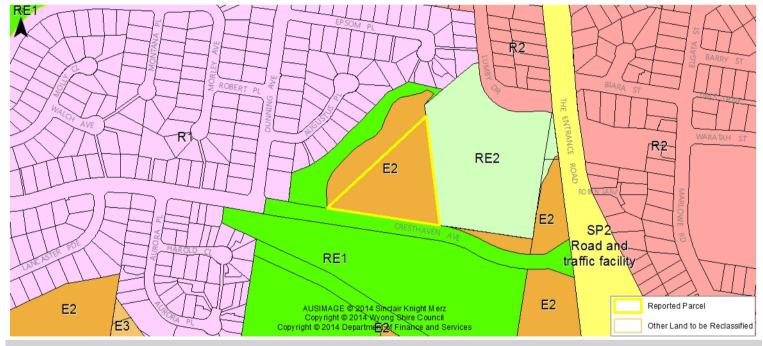
(ii) for a purpose that is declared to be a purpose that falls within the scope of this definition by means of an order published in the Gazette by the Minister administering the Crown Lands Act 1989,

being a Crown reserve in respect of which a council has been appointed as manager of a reserve trust for the reserve or for which no reserve trust has been established, or

(h) land declared to be a public reserve and placed under the control of a council under section 52 of the State Roads Act 1986 , or

(i) land dedicated as a public reserve and placed under the control of a council under section 159 of the Roads Act 1993

Zoning Map 2013 LEP





Property Demographics	
1. Address of Property	30W Rotherham Street BATEAU BAY NSW 2261
2. Land Area (Square Metres)	34790 m2
3. Deposited Plan (DP) No.	Lot 204 DP 777430
4. Certificate of Title / Torrens Numbers	Folio Identifier 204/777430
5. Plan of Management (POM) Reference	Nil
6. Land Dedicated Under EP&A Act s.94	No
7. Council Resolution Required for s.94 Acquisitions	Nil
8. Acquisition Conditions	Nil
9. Discharges - LGA s.30 Impediments	No
10. Current Use	Drainage
11. Proposed Use	Drainage
12. Current Zone: Wyong Shire Council LEP 2013	E2 Environmental Conservation
13. Aerial Image	Included - Attached
14. Zoning Map LEP 2013	Included - Attached
15. Certificate of Title	Can be viewed upon request, the information in the Certificate of Title is contained in this document.
Compliance with DoP Note PN09-003 - Check List	
16. Reason (Overall) for Change of Classifications	The reclassification of Council's community landholdings is in accordance with Council's Property Strategy which is built upon ensuring adequate and well maintained property infrastructure is available for core Council services. A sustainable property portfolio will meet the diverse needs of the community whilst generating an on-going commercial revenue stream for Council which can be reinvested into improved property assets which are aligned with future service delivery needs.
17. Current Classification	Community
18. Proposed New Classification	Operational
19. Specific Reason for Reclassification	Drainage - functional operation of Council
20. Council's Ownership	Yes
21. Council's Interest in the Land	Fee Simple
22. Acquisition Details	Notification in Government Gazette
23. Reason for Acquisition	Public Reserve
24. Agreements Over the Land	No
25. Identification of Gain or Loss from Reclassification	Nil
26. Identify Asset Management Objectives	Council's Property Strategy sets a framework to ensure existing assets are aligned with service delivery objectives and asset use is optimised to reduce cost and improve efficiency. Any divestment of surplus and non-performing assets will provide Council with additional capital for reinvestment into improved property assets aligned with future service delivery needs.
27. Identify any Agreement for Sale or Lease of Land	No
28. Relevant Plan Making Matters Under EP&A Act	All relevant matters including zoning and current and proposed use are included
29. Copy of Practice Note Department of Planning PN09-003	Included – attached to Planning Proposal.
30. Definition of Public Land Check List	"public land" means any land (including a public reserve) vested in or under the control of the council, but does not include: (a) a public road, or (b) land to which the Crown Lands Act 1989 applies, or (c) a common, or (d) land subject to the Trustees of Schools of Arts Enabling Act 1902, or (e) a regional park under the National Parks and Wildlife Act 1974.
31. Definition of Public Reserve Check List	"public reserve" means: (a) a public park, or (b) any land conveyed or transferred to the council under section 340A of the

Local Government Act 1919 , or

(c) any land dedicated or taken to be dedicated as a public reserve under section 340C or 340D of the Local Government Act 1919, or

(d) any land dedicated or taken to be dedicated under section 49 or 50, or (e) any land vested in the council, and declared to be a public reserve, under section 37AAA of the Crown Lands Consolidation Act 1913, or

(f) any land vested in the council, and declared to be a public reserve, under section 76 of the Crown Lands Act 1989 , or

(g) a Crown reserve that is dedicated or reserved:

(i) for public recreation or for a public cemetery, or

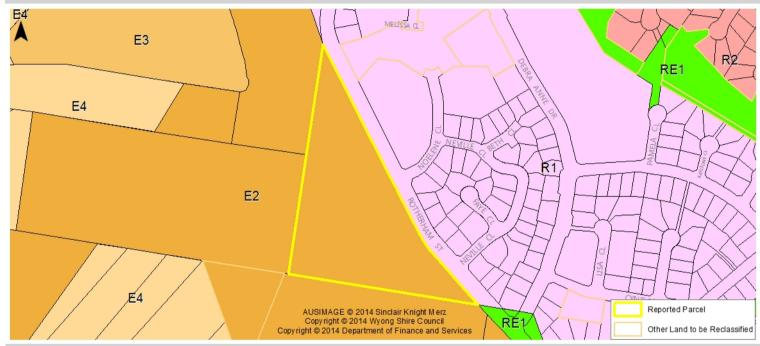
(ii) for a purpose that is declared to be a purpose that falls within the scope of this definition by means of an order published in the Gazette by the Minister administering the Crown Lands Act 1989,

being a Crown reserve in respect of which a council has been appointed as manager of a reserve trust for the reserve or for which no reserve trust has been established, or

(h) land declared to be a public reserve and placed under the control of a council under section 52 of the State Roads Act 1986 , or

(i) land dedicated as a public reserve and placed under the control of a council under section 159 of the Roads Act 1993

Zoning Map 2013 LEP



Aerial Image



Property Demographics	
1. Address of Property	68W Bateau Bay Road BATEAU BAY NSW 2261
2. Land Area (Square Metres)	8366 m2
3. Deposited Plan (DP) No.	Lot 207 DP 24621
4. Certificate of Title / Torrens Numbers	Lot 207/24621 being Vol 7778 Fol 231
5. Plan of Management (POM) Reference	Plan of Management No. 5 for Sportsgrounds, Parks and General Community Use
6. Land Dedicated Under EP&A Act s.94	Yes
7. Council Resolution Required for s.94 Acquisitions	Nil
8. Acquisition Conditions	Nil
9. Discharges - LGA s.30 Impediments	Yes
10. Current Use	Vacant land, Drainage land and Sewer main
11. Proposed Use	Vacant Land, Drainage land and Sewer main
12. Current Zone: Wyong Shire Council LEP 2013	RE1 Public Recreation
13. Aerial Image	Included - Attached
14. Zoning Map LEP 2013	Included - Attached
15. Certificate of Title	Can be viewed upon request, the information in the Certificate of Title is contained in this document.
Compliance with DoP Note PN09-003 - Check List	
16. Reason (Overall) for Change of Classifications	The reclassification of Council's community landholdings is in accordance with Council's Property Strategy which is built upon ensuring adequate and well maintained property infrastructure is available for core Council services. A sustainable property portfolio will meet the diverse needs of the community whilst generating an on-going commercial revenue stream for Council which can be reinvested into improved property assets which are aligned with future service delivery needs.
17. Current Classification	Community
18. Proposed New Classification	Operational
19. Specific Reason for Reclassification	Drainage land and sewer main
20. Council's Ownership	Yes
21. Council's Interest in the Land	Fee Simple
22. Acquisition Details	Created in Deposited Plan 24621 as Public Garden and Recreation Space
23. Reason for Acquisition	Vacant land, potential for redevelopment
24. Agreements Over the Land	No
25. Identification of Gain or Loss from Reclassification	Nil
26. Identify Asset Management Objectives	Council's Property Strategy sets a framework to ensure existing assets are aligned with service delivery objectives and asset use is optimised to reduce cost and improve efficiency. Any divestment of surplus and non-performing assets will provide Council with additional capital for reinvestment into improved property assets aligned with future service delivery needs.
27. Identify any Agreement for Sale or Lease of Land	No
28. Relevant Plan Making Matters Under EP&A Act	All relevant matters including zoning and current and proposed use are included
29. Copy of Practice Note Department of Planning PN09-003	Included – attached to Planning Proposal.
30. Definition of Public Land Check List	 "public land" means any land (including a public reserve) vested in or under the control of the council, but does not include: (a) a public road, or (b) land to which the Crown Lands Act 1989 applies, or (c) a common, or (d) land subject to the Trustees of Schools of Arts Enabling Act 1902, or (e) a regional park under the National Parks and Wildlife Act 1974.
31. Definition of Public Reserve Check List	"public reserve" means: (a) a public park, or

(c) any land dedicated or taken to be dedicated as a public reserve under section 340C or 340D of the Local Government Act 1919, or

(d) any land dedicated or taken to be dedicated under section 49 or 50, or (e) any land vested in the council, and declared to be a public reserve, under section 37AAA of the Crown Lands Consolidation Act 1913, or

(f) any land vested in the council, and declared to be a public reserve, under section 76 of the Crown Lands Act 1989 , or

(g) a Crown reserve that is dedicated or reserved:

(i) for public recreation or for a public cemetery, or

(ii) for a purpose that is declared to be a purpose that falls within the scope of this definition by means of an order published in the Gazette by the Minister administering the Crown Lands Act 1989,

being a Crown reserve in respect of which a council has been appointed as manager of a reserve trust for the reserve or for which no reserve trust has been established, or

(h) land declared to be a public reserve and placed under the control of a council under section 52 of the State Roads Act 1986 , or

(i) land dedicated as a public reserve and placed under the control of a council under section 159 of the Roads Act 1993

Zoning Map 2013 LEP





Property Demographics	
1. Address of Property	6W Banks Close BATEAU BAY NSW 2261
2. Land Area (Square Metres)	1930 m2
3. Deposited Plan (DP) No.	Lot 96 DP 262204
4. Certificate of Title / Torrens Numbers	Lot 96/262204 being Vol 14599 Fol 153
5. Plan of Management (POM) Reference	Plan of Management No. 5 for Sportsgrounds, Parks and General Community Use
6. Land Dedicated Under EP&A Act s.94	Yes
7. Council Resolution Required for s.94 Acquisitions	Nil
8. Acquisition Conditions	Nil
9. Discharges - LGA s.30 Impediments	Yes
10. Current Use	Vacant land, Drainage land and Sewer main
11. Proposed Use	Vacant Land, Drainage land and Sewer main
12. Current Zone: Wyong Shire Council LEP 2013	RE1 Public Recreation
13. Aerial Image	Included - Attached
14. Zoning Map LEP 2013	Included - Attached
15. Certificate of Title	Can be viewed upon request, the information in the Certificate of Title is contained in this document.
Compliance with DoP Note PN09-003 - Check List	
16. Reason (Overall) for Change of Classifications	The reclassification of Council's community landholdings is in accordance with Council's Property Strategy which is built upon ensuring adequate and well maintained property infrastructure is available for core Council services. A sustainable property portfolio will meet the diverse needs of the community whilst generating an on-going commercial revenue stream for Council which can be reinvested into improved property assets which are aligned with future service delivery needs.
17. Current Classification	Community
18. Proposed New Classification	Operational
19. Specific Reason for Reclassification	Vacant land, Drainage land and sewer main
20. Council's Ownership	Yes
21. Council's Interest in the Land	Fee Simple
22. Acquisition Details	Created in Deposited Plan 262204 as Public Reserve
23. Reason for Acquisition	Vacant Land; Drainage, and sewer
24. Agreements Over the Land	Yes - Easement
25. Identification of Gain or Loss from Reclassification	Nil
26. Identify Asset Management Objectives	Council's Property Strategy sets a framework to ensure existing assets are aligned with service delivery objectives and asset use is optimised to reduce cost and improve efficiency. Any divestment of surplus and non-performing assets will provide Council with additional capital for reinvestment into improved property assets aligned with future service delivery needs.
27. Identify any Agreement for Sale or Lease of Land	No
28. Relevant Plan Making Matters Under EP&A Act	All relevant matters including zoning and current and proposed use are included
29. Copy of Practice Note Department of Planning PN09-003	Included – attached to Planning Proposal.
30. Definition of Public Land Check List	 "public land" means any land (including a public reserve) vested in or under the control of the council, but does not include: (a) a public road, or (b) land to which the Crown Lands Act 1989 applies, or (c) a common, or (d) land subject to the Trustees of Schools of Arts Enabling Act 1902, or (e) a regional park under the National Parks and Wildlife Act 1974.
31. Definition of Public Reserve Check List	"public reserve" means: (a) a public park, or

(c) any land dedicated or taken to be dedicated as a public reserve under section 340C or 340D of the Local Government Act 1919, or

(d) any land dedicated or taken to be dedicated under section 49 or 50, or (e) any land vested in the council, and declared to be a public reserve, under section 37AAA of the Crown Lands Consolidation Act 1913, or

(f) any land vested in the council, and declared to be a public reserve, under section 76 of the Crown Lands Act 1989 , or

(g) a Crown reserve that is dedicated or reserved:

(i) for public recreation or for a public cemetery, or

(ii) for a purpose that is declared to be a purpose that falls within the scope of this definition by means of an order published in the Gazette by the Minister administering the Crown Lands Act 1989,

being a Crown reserve in respect of which a council has been appointed as manager of a reserve trust for the reserve or for which no reserve trust has been established, or

(h) land declared to be a public reserve and placed under the control of a council under section 52 of the State Roads Act 1986 , or

(i) land dedicated as a public reserve and placed under the control of a council under section 159 of the Roads Act 1993

Zoning Map 2013 LEP





Property Demographics	
1. Address of Property	9-13 Wandella Avenue BATEAU BAY NSW 2261
2. Land Area (Square Metres)	4031.6 m2
3. Deposited Plan (DP) No.	Lot 51 DP 24621, Lot 52 DP 24621, Lot 53 DP 24621, Lot 64 DP 24621, Lot 65 DP 24621, Lot 66 DP 24621
4. Certificate of Title / Torrens Numbers	Lot 51/24621, Lot 52/24621, Lot 53/24621, Lot 64/24621, Lot 65/24621, Lot 66/24621 being Vol 7332 Fol 63 Auto Consol 7332-63
5. Plan of Management (POM) Reference	Plan of Management No. 5 for Sportsgrounds, Parks and General Community Use
6. Land Dedicated Under EP&A Act s.94	No
7. Council Resolution Required for s.94 Acquisitions	Nil
8. Acquisition Conditions	Nil
9. Discharges - LGA s.30 Impediments	No
10. Current Use	Drainage and Sewer Main
11. Proposed Use	Drainage and Sewer Main
12. Current Zone: Wyong Shire Council LEP 2013	RE1 Public Recreation
13. Aerial Image	Included - Attached
14. Zoning Map LEP 2013	Included - Attached
15. Certificate of Title	Can be viewed upon request, the information in the Certificate of Title is contained in this document.
Compliance with DoP Note PN09-003 - Check List	
16. Reason (Overall) for Change of Classifications	The reclassification of Council's community landholdings is in accordance with Council's Property Strategy which is built upon ensuring adequate and well maintained property infrastructure is available for core Council services. A sustainable property portfolio will meet the diverse needs of the community whilst generating an on-going commercial revenue stream for Council which can be reinvested into improved property assets which are aligned with future service delivery needs.
17. Current Classification	Community
18. Proposed New Classification	Operational
19. Specific Reason for Reclassification	Drainage and Sewer Main - functional operations of Council
20. Council's Ownership	Yes
21. Council's Interest in the Land	Fee Simple
22. Acquisition Details	Transfer
23. Reason for Acquisition	Watercourse
24. Agreements Over the Land	No
25. Identification of Gain or Loss from Reclassification	Nil
26. Identify Asset Management Objectives	Council's Property Strategy sets a framework to ensure existing assets are aligned with service delivery objectives and asset use is optimised to reduce cost and improve efficiency. Any divestment of surplus and non-performing assets will provide Council with additional capital for reinvestment into improved property assets aligned with future service delivery needs.
27. Identify any Agreement for Sale or Lease of Land	No
28. Relevant Plan Making Matters Under EP&A Act	All relevant matters including zoning and current and proposed use are included
29. Copy of Practice Note Department of Planning PN09-003	Included – attached to Planning Proposal.
30. Definition of Public Land Check List	 "public land" means any land (including a public reserve) vested in or under the control of the council, but does not include: (a) a public road, or (b) land to which the Crown Lands Act 1989 applies, or (c) a common, or (d) land subject to the Trustees of Schools of Arts Enabling Act 1902, or (e) a regional park under the National Parks and Wildlife Act 1974.

31. Definition of Public Reserve Check List "public reserve" means: (a) a public park, or (b) any land conveyed or transferred to the council under section 340A of the Local Government Act 1919, or (c) any land dedicated or taken to be dedicated as a public reserve under section 340C or 340D of the Local Government Act 1919, or (d) any land dedicated or taken to be dedicated under section 49 or 50, or (e) any land vested in the council, and declared to be a public reserve, under section 37AAA of the Crown Lands Consolidation Act 1913, or (f) any land vested in the council, and declared to be a public reserve, under section 76 of the Crown Lands Act 1989, or (g) a Crown reserve that is dedicated or reserved: (i) for public recreation or for a public cemetery, or (ii) for a purpose that is declared to be a purpose that falls within the scope of this definition by means of an order published in the Gazette by the Minister administering the Crown Lands Act 1989, being a Crown reserve in respect of which a council has been appointed as manager of a reserve trust for the reserve or for which no reserve trust has been established, or (h) land declared to be a public reserve and placed under the control of a council under section 52 of the State Roads Act 1986, or (i) land dedicated as a public reserve and placed under the control of a council under section 159 of the Roads Act 1993

Zoning Map 2013 LEP



Aerial Image



Property Demographics	
1. Address of Property	91W Eastern Road BATEAU BAY NSW 2261
2. Land Area (Square Metres)	19360 m2
3. Deposited Plan (DP) No.	Lot 35 DP 710255
4. Certificate of Title / Torrens Numbers	Folio Identifier 35/710255
5. Plan of Management (POM) Reference	Plan of Management No. 5 for Sportsgrounds, Parks and General Community Use
6. Land Dedicated Under EP&A Act s.94	No
7. Council Resolution Required for s.94 Acquisitions	Nil
8. Acquisition Conditions	Nil
9. Discharges - LGA s.30 Impediments	No
10. Current Use	Vacant Land and Telecommunication Tower
11. Proposed Use	Vacant Land and Telecommunication Tower
12. Current Zone: Wyong Shire Council LEP 2013	RE1 Public Recreation
13. Aerial Image	Included - Attached
14. Zoning Map LEP 2013	Included - Attached
15. Certificate of Title	Can be viewed upon request, the information in the Certificate of Title is contained in this document.
Compliance with DoP Note PN09-003 - Check List	
16. Reason (Overall) for Change of Classifications	The reclassification of Council's community landholdings is in accordance with Council's Property Strategy which is built upon ensuring adequate and well maintained property infrastructure is available for core Council services. A sustainable property portfolio will meet the diverse needs of the community whilst generating an on-going commercial revenue stream for Council which can be reinvested into improved property assets which are aligned with future service delivery needs.
17. Current Classification	Community
18. Proposed New Classification	Operational
19. Specific Reason for Reclassification	Vacant Land
20. Council's Ownership	Yes
21. Council's Interest in the Land	Fee Simple
22. Acquisition Details	Transfer
23. Reason for Acquisition	Park
24. Agreements Over the Land	No
25. Identification of Gain or Loss from Reclassification	Nil
26. Identify Asset Management Objectives	Council's Property Strategy sets a framework to ensure existing assets are aligned with service delivery objectives and asset use is optimised to reduce cost and improve efficiency. Any divestment of surplus and non-performing assets will provide Council with additional capital for reinvestment into improved property assets aligned with future service delivery needs.
27. Identify any Agreement for Sale or Lease of Land	Yes
28. Relevant Plan Making Matters Under EP&A Act	All relevant matters including zoning and current and proposed use are included
29. Copy of Practice Note Department of Planning PN09-003	Included – attached to Planning Proposal.
30. Definition of Public Land Check List	 "public land" means any land (including a public reserve) vested in or under the control of the council, but does not include: (a) a public road, or (b) land to which the Crown Lands Act 1989 applies, or (c) a common, or (d) land subject to the Trustees of Schools of Arts Enabling Act 1902, or (e) a regional park under the National Parks and Wildlife Act 1974.
31. Definition of Public Reserve Check List	"public reserve" means: (a) a public park, or

(c) any land dedicated or taken to be dedicated as a public reserve under section 340C or 340D of the Local Government Act 1919, or

(d) any land dedicated or taken to be dedicated under section 49 or 50, or (e) any land vested in the council, and declared to be a public reserve, under section 37AAA of the Crown Lands Consolidation Act 1913, or

(f) any land vested in the council, and declared to be a public reserve, under section 76 of the Crown Lands Act 1989 , or

(g) a Crown reserve that is dedicated or reserved:

(i) for public recreation or for a public cemetery, or

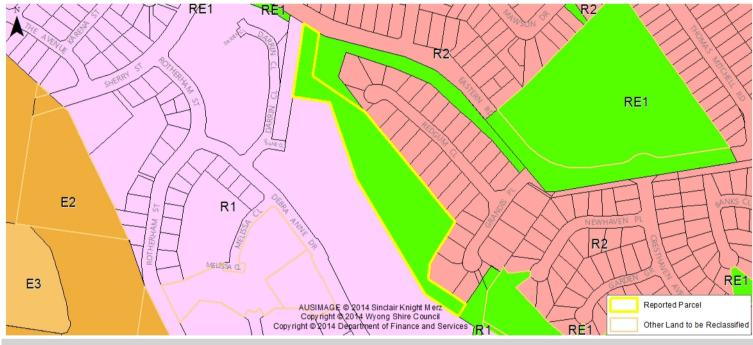
(ii) for a purpose that is declared to be a purpose that falls within the scope of this definition by means of an order published in the Gazette by the Minister administering the Crown Lands Act 1989,

being a Crown reserve in respect of which a council has been appointed as manager of a reserve trust for the reserve or for which no reserve trust has been established, or

(h) land declared to be a public reserve and placed under the control of a council under section 52 of the State Roads Act 1986 , or

(i) land dedicated as a public reserve and placed under the control of a council under section 159 of the Roads Act 1993

Zoning Map 2013 LEP





Property Demographics	
1. Address of Property	Apex Park 54 Sabrina Avenue BATEAU BAY NSW 2261
2. Land Area (Square Metres)	9846.2 m2
3. Deposited Plan (DP) No.	Lot 166 DP 29860
4. Certificate of Title / Torrens Numbers	Lot 166/29860 being Vol 7927 Fol 212
5. Plan of Management (POM) Reference	Plan of Management No. 5 for Sportsgrounds, Parks and General Community Use
6. Land Dedicated Under EP&A Act s.94	No
7. Council Resolution Required for s.94 Acquisitions	Nil
8. Acquisition Conditions	Nil
9. Discharges - LGA s.30 Impediments	No
10. Current Use	Drainage and Sewer Main
11. Proposed Use	Drainage and Sewer Main
12. Current Zone: Wyong Shire Council LEP 2013	RE1 Public Recreation
13. Aerial Image	Included - Attached
14. Zoning Map LEP 2013	Included - Attached
15. Certificate of Title	Can be viewed upon request, the information in the Certificate of Title is contained in this document.
Compliance with DoP Note PN09-003 - Check List	
16. Reason (Overall) for Change of Classifications	The reclassification of Council's community landholdings is in accordance with Council's Property Strategy which is built upon ensuring adequate and well maintained property infrastructure is available for core Council services. A sustainable property portfolio will meet the diverse needs of the community whilst generating an on-going commercial revenue stream for Council which can be reinvested into improved property assets which are aligned with future service delivery needs.
17. Current Classification	Community
18. Proposed New Classification	Operational
19. Specific Reason for Reclassification	Drainage and Sewer Main - functional operations of Council
20. Council's Ownership	Yes
21. Council's Interest in the Land	Fee Simple
22. Acquisition Details	Transfer
23. Reason for Acquisition	Infrastructure
24. Agreements Over the Land	No
25. Identification of Gain or Loss from Reclassification	Nil
26. Identify Asset Management Objectives	Council's Property Strategy sets a framework to ensure existing assets are aligned with service delivery objectives and asset use is optimised to reduce cost and improve efficiency. Any divestment of surplus and non-performing assets will provide Council with additional capital for reinvestment into improved property assets aligned with future service delivery needs.
27. Identify any Agreement for Sale or Lease of Land	No
28. Relevant Plan Making Matters Under EP&A Act	All relevant matters including zoning and current and proposed use are included
29. Copy of Practice Note Department of Planning PN09-003	Included – attached to Planning Proposal.
30. Definition of Public Land Check List	"public land" means any land (including a public reserve) vested in or under the control of the council, but does not include: (a) a public road, or (b) land to which the Crown Lands Act 1989 applies, or (c) a common, or (d) land subject to the Trustees of Schools of Arts Enabling Act 1902, or (e) a regional park under the National Parks and Wildlife Act 1974.
31. Definition of Public Reserve Check List	"public reserve" means: (a) a public park, or

(c) any land dedicated or taken to be dedicated as a public reserve under section 340C or 340D of the Local Government Act 1919, or

(d) any land dedicated or taken to be dedicated under section 49 or 50, or (e) any land vested in the council, and declared to be a public reserve, under section 37AAA of the Crown Lands Consolidation Act 1913, or

(f) any land vested in the council, and declared to be a public reserve, under section 76 of the Crown Lands Act 1989 , or

(g) a Crown reserve that is dedicated or reserved:

(i) for public recreation or for a public cemetery, or

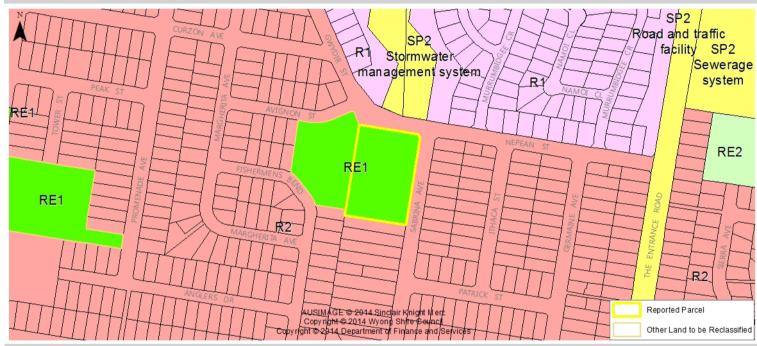
(ii) for a purpose that is declared to be a purpose that falls within the scope of this definition by means of an order published in the Gazette by the Minister administering the Crown Lands Act 1989,

being a Crown reserve in respect of which a council has been appointed as manager of a reserve trust for the reserve or for which no reserve trust has been established, or

(h) land declared to be a public reserve and placed under the control of a council under section 52 of the State Roads Act 1986 , or

(i) land dedicated as a public reserve and placed under the control of a council under section 159 of the Roads Act 1993

Zoning Map 2013 LEP





Property Demographics	
1. Address of Property	Apex Park 8W Fishermens Bend BATEAU BAY NSW 2261
2. Land Area (Square Metres)	8220.3 m2
3. Deposited Plan (DP) No.	Lot 101 DP 533181
4. Certificate of Title / Torrens Numbers	Lot 101/533181 being Vol 11010 Fol 64
5. Plan of Management (POM) Reference	Plan of Management No. 5 for Sportsgrounds, Parks and General Community Use
6. Land Dedicated Under EP&A Act s.94	No
7. Council Resolution Required for s.94 Acquisitions	Nil
8. Acquisition Conditions	Nil
9. Discharges - LGA s.30 Impediments	Yes
10. Current Use	Park and Sewer Main
11. Proposed Use	Park and Sewer Main
12. Current Zone: Wyong Shire Council LEP 2013	RE1 Public Recreation
13. Aerial Image	Included - Attached
14. Zoning Map LEP 2013	Included - Attached
15. Certificate of Title	Can be viewed upon request, the information in the Certificate of Title is contained in this document.
Compliance with DoP Note PN09-003 - Check List	
16. Reason (Overall) for Change of Classifications	The reclassification of Council's community landholdings is in accordance with Council's Property Strategy which is built upon ensuring adequate and well maintained property infrastructure is available for core Council services. A sustainable property portfolio will meet the diverse needs of the community whilst generating an on-going commercial revenue stream for Council which can be reinvested into improved property assets which are aligned with future service delivery needs.
17. Current Classification	Community
18. Proposed New Classification	Operational
19. Specific Reason for Reclassification	Park and Sewer Main - functional operations of Council
20. Council's Ownership	Yes
21. Council's Interest in the Land	Fee Simple
22. Acquisition Details	Dedicated in Deposited Plan 533181 as Public Reserve
23. Reason for Acquisition	Park and Sewer Main
24. Agreements Over the Land	No
25. Identification of Gain or Loss from Reclassification	Nil
26. Identify Asset Management Objectives	Council's Property Strategy sets a framework to ensure existing assets are aligned with service delivery objectives and asset use is optimised to reduce cost and improve efficiency. Any divestment of surplus and non-performing assets will provide Council with additional capital for reinvestment into improved property assets aligned with future service delivery needs.
27. Identify any Agreement for Sale or Lease of Land	No
28. Relevant Plan Making Matters Under EP&A Act	All relevant matters including zoning and current and proposed use are included
29. Copy of Practice Note Department of Planning PN09-003	Included – attached to Planning Proposal.
30. Definition of Public Land Check List	 "public land" means any land (including a public reserve) vested in or under the control of the council, but does not include: (a) a public road, or (b) land to which the Crown Lands Act 1989 applies, or (c) a common, or (d) land subject to the Trustees of Schools of Arts Enabling Act 1902, or (e) a regional park under the National Parks and Wildlife Act 1974.
31. Definition of Public Reserve Check List	"public reserve" means: (a) a public park, or

(c) any land dedicated or taken to be dedicated as a public reserve under section 340C or 340D of the Local Government Act 1919, or

(d) any land dedicated or taken to be dedicated under section 49 or 50, or (e) any land vested in the council, and declared to be a public reserve, under section 37AAA of the Crown Lands Consolidation Act 1913, or

(f) any land vested in the council, and declared to be a public reserve, under section 76 of the Crown Lands Act 1989 , or

(g) a Crown reserve that is dedicated or reserved:

(i) for public recreation or for a public cemetery, or

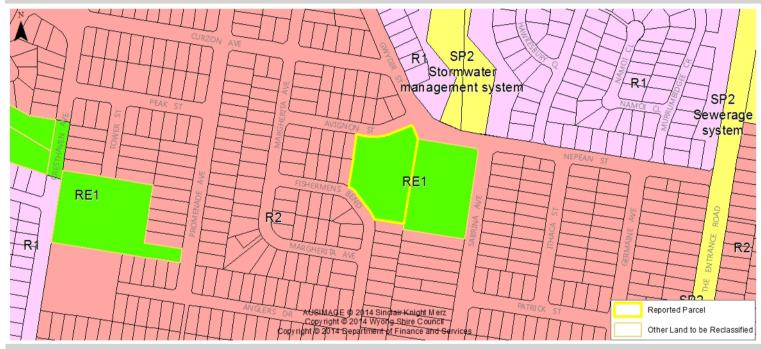
(ii) for a purpose that is declared to be a purpose that falls within the scope of this definition by means of an order published in the Gazette by the Minister administering the Crown Lands Act 1989,

being a Crown reserve in respect of which a council has been appointed as manager of a reserve trust for the reserve or for which no reserve trust has been established, or

(h) land declared to be a public reserve and placed under the control of a council under section 52 of the State Roads Act 1986 , or

(i) land dedicated as a public reserve and placed under the control of a council under section 159 of the Roads Act 1993

Zoning Map 2013 LEP





Property Demographics	
1. Address of Property	Cynthia St Community Centre 10 Cynthia Street BATEAU BAY NSW 2261
2. Land Area (Square Metres)	1765 m2
3. Deposited Plan (DP) No.	Lot 901 DP 786123
4. Certificate of Title / Torrens Numbers	F/I 901/786123
5. Plan of Management (POM) Reference	Plan of Management No. 5 for Sportsgrounds, Parks and General Community Use
6. Land Dedicated Under EP&A Act s.94	No
7. Council Resolution Required for s.94 Acquisitions	Nil
8. Acquisition Conditions	Nil
9. Discharges - LGA s.30 Impediments	No
10. Current Use	Cynthia St Community Centre
11. Proposed Use	Cynthia St Community Centre
12. Current Zone: Wyong Shire Council LEP 2013	R1 General Residential
13. Aerial Image	Included - Attached
14. Zoning Map LEP 2013	Included - Attached
15. Certificate of Title	Can be viewed upon request, the information in the Certificate of Title is contained in this document.
Compliance with DoP Note PN09-003 - Check List	
16. Reason (Overall) for Change of Classifications	The reclassification of Council's community landholdings is in accordance with Council's Property Strategy which is built upon ensuring adequate and well maintained property infrastructure is available for core Council services. A sustainable property portfolio will meet the diverse needs of the community whilst generating an on-going commercial revenue stream for Council which can be reinvested into improved property assets which are aligned with future service delivery needs.
17. Current Classification	Community
18. Proposed New Classification	Operational
19. Specific Reason for Reclassification	Contains community facilities for the functional operations of Council
20. Council's Ownership	Yes
21. Council's Interest in the Land	Fee Simple
22. Acquisition Details	Transfer
23. Reason for Acquisition	Sewer main
24. Agreements Over the Land	Yes - this is a 355 Committee
25. Identification of Gain or Loss from Reclassification	Nil
26. Identify Asset Management Objectives	Council's Property Strategy sets a framework to ensure existing assets are aligned with service delivery objectives and asset use is optimised to reduce cost and improve efficiency. Any divestment of surplus and non-performing assets will provide Council with additional capital for reinvestment into improved property assets aligned with future service delivery needs.
27. Identify any Agreement for Sale or Lease of Land	No
28. Relevant Plan Making Matters Under EP&A Act	All relevant matters including zoning and current and proposed use are included
29. Copy of Practice Note Department of Planning PN09-003	Included – attached to Planning Proposal.
30. Definition of Public Land Check List	 "public land" means any land (including a public reserve) vested in or under the control of the council, but does not include: (a) a public road, or (b) land to which the Crown Lands Act 1989 applies, or (c) a common, or (d) land subject to the Trustees of Schools of Arts Enabling Act 1902, or (e) a regional park under the National Parks and Wildlife Act 1974.
31. Definition of Public Reserve Check List	"public reserve" means: (a) a public park, or

(c) any land dedicated or taken to be dedicated as a public reserve under section 340C or 340D of the Local Government Act 1919, or

(d) any land dedicated or taken to be dedicated under section 49 or 50, or (e) any land vested in the council, and declared to be a public reserve, under section 37AAA of the Crown Lands Consolidation Act 1913, or

(f) any land vested in the council, and declared to be a public reserve, under section 76 of the Crown Lands Act 1989 , or

(g) a Crown reserve that is dedicated or reserved:

(i) for public recreation or for a public cemetery, or

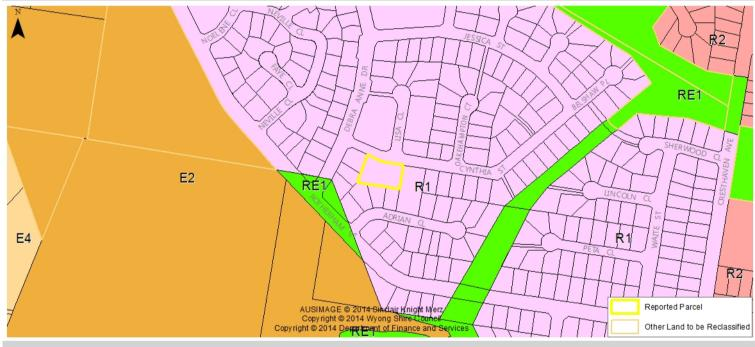
(ii) for a purpose that is declared to be a purpose that falls within the scope of this definition by means of an order published in the Gazette by the Minister administering the Crown Lands Act 1989,

being a Crown reserve in respect of which a council has been appointed as manager of a reserve trust for the reserve or for which no reserve trust has been established, or

(h) land declared to be a public reserve and placed under the control of a council under section 52 of the State Roads Act 1986 , or

(i) land dedicated as a public reserve and placed under the control of a council under section 159 of the Roads Act 1993

Zoning Map 2013 LEP



Aerial Image



To provide greater flexibility in the management and use of Council's property portfolio, Council is proposing all its 'community' land holdings be classified as 'operational' lands. The legislative requirements set down for the administration of community lands are onerous, restrictive and result in additional cost and resource burden for Council. This additional cost does not translate into improved community or service delivery outcomes but rather curtails Council's capacity to manage its lands efficiently. The reclassification of this land will ensure it can continue to be used and managed for the purpose for which it was acquired, or to enable the lease or disposal of the land. Currently Council has not identified any of the properties for disposal.

Property Demographics	
1. Address of Property	190W Cresthaven Avenue BATEAU BAY NSW 2261
2. Land Area (Square Metres)	11380 m2
3. Deposited Plan (DP) No.	Lot 538 DP 794230
4. Certificate of Title / Torrens Numbers	Folio Identifier 538/794230
5. Plan of Management (POM) Reference	Plan of Management No. 5 for Sportsgrounds, Parks and General Community Use
6. Land Dedicated Under EP&A Act s.94	No
7. Council Resolution Required for s.94 Acquisitions	Nil
8. Acquisition Conditions	Nil
9. Discharges - LGA s.30 Impediments	No
10. Current Use	Park
11. Proposed Use	Park
12. Current Zone: Wyong Shire Council LEP 2013	RE1 Public Recreation
13. Aerial Image	Included - Attached
14. Zoning Map LEP 2013	Included - Attached
15. Certificate of Title	Can be viewed upon request, the information in the Certificate of Title is contained in this document.
Compliance with DoP Note PN09-003 - Check List	
16. Reason (Overall) for Change of Classifications	The reclassification of Council's community landholdings is in accordance with Council's Property Strategy which is built upon ensuring adequate and well maintained property infrastructure is available for core Council services. A sustainable property portfolio will meet the diverse needs of the community whilst generating an on-going commercial revenue stream for Council which can be reinvested into improved property assets which are aligned with future service delivery needs.
17. Current Classification	Community
18. Proposed New Classification	Operational
19. Specific Reason for Reclassification	Functional operations of Council
20. Council's Ownership	Yes
21. Council's Interest in the Land	Fee Simple
22. Acquisition Details	Notification in Government Gazette
23. Reason for Acquisition	Recreation Area
24. Agreements Over the Land	No
25. Identification of Gain or Loss from Reclassification	Nil
26. Identify Asset Management Objectives	Council's Property Strategy sets a framework to ensure existing assets are aligned with service delivery objectives and asset use is optimised to reduce cost and improve efficiency. Any divestment of surplus and non-performing assets will provide Council with additional capital for reinvestment into improved property assets aligned with future service delivery needs.
27. Identify any Agreement for Sale or Lease of Land	No
28. Relevant Plan Making Matters Under EP&A Act	All relevant matters including zoning and current and proposed use are included
29. Copy of Practice Note Department of Planning PN09-003	Included – attached to Planning Proposal.
30. Definition of Public Land Check List	"public land" means any land (including a public reserve) vested in or under the control of the council, but does not include: (a) a public road, or (b) land to which the Crown Lands Act 1989 applies, or (c) a common, or (d) land subject to the Trustees of Schools of Arts Enabling Act 1902, or (e) a regional park under the National Parks and Wildlife Act 1974.
31. Definition of Public Reserve Check List	"public reserve" means:

31. Definition of Public Reserve Check List

"public reserve" means:

(c) any land dedicated or taken to be dedicated as a public reserve under section 340C or 340D of the Local Government Act 1919, or

(d) any land dedicated or taken to be dedicated under section 49 or 50, or (e) any land vested in the council, and declared to be a public reserve, under section 37AAA of the Crown Lands Consolidation Act 1913, or

(f) any land vested in the council, and declared to be a public reserve, under section 76 of the Crown Lands Act 1989 , or

(g) a Crown reserve that is dedicated or reserved:

(i) for public recreation or for a public cemetery, or

(ii) for a purpose that is declared to be a purpose that falls within the scope of this definition by means of an order published in the Gazette by the Minister administering the Crown Lands Act 1989,

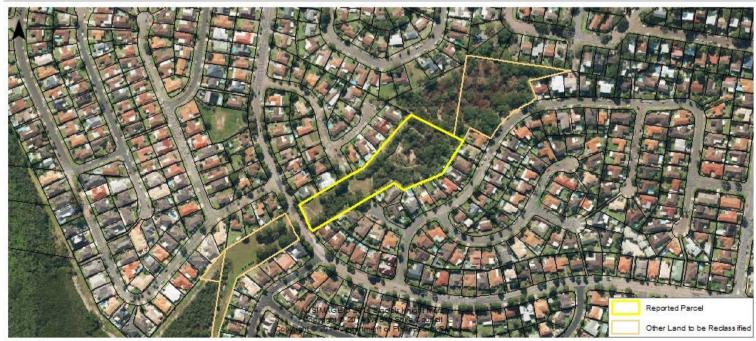
being a Crown reserve in respect of which a council has been appointed as manager of a reserve trust for the reserve or for which no reserve trust has been established, or

(h) land declared to be a public reserve and placed under the control of a council under section 52 of the State Roads Act 1986 , or

(i) land dedicated as a public reserve and placed under the control of a council under section 159 of the Roads Act 1993

Zoning Map 2013 LEP





To provide greater flexibility in the management and use of Council's property portfolio, Council is proposing all its 'community' land holdings be classified as 'operational' lands. The legislative requirements set down for the administration of community lands are onerous, restrictive and result in additional cost and resource burden for Council. This additional cost does not translate into improved community or service delivery outcomes but rather curtails Council's capacity to manage its lands efficiently. The reclassification of this land will ensure it can continue to be used and managed for the purpose for which it was acquired, or to enable the lease or disposal of the land. Currently Council has not identified any of the properties for disposal.

Property Demographics

Property Demographics	
1. Address of Property	Youth & Communty Centre 12 Debra Anne Dr BATEAU BAY NSW 2261
2. Land Area (Square Metres)	6382 m2
3. Deposited Plan (DP) No.	Lot 7233 DP 812773
4. Certificate of Title / Torrens Numbers	Folio Identifier 7233/812773
5. Plan of Management (POM) Reference	Nil
6. Land Dedicated Under EP&A Act s.94	No
7. Council Resolution Required for s.94 Acquisitions	Nil
8. Acquisition Conditions	Nil
9. Discharges - LGA s.30 Impediments	No
10. Current Use	Community facility
11. Proposed Use	Community facility
12. Current Zone: Wyong Shire Council LEP 2013	R1 General Residential
13. Aerial Image	Included - Attached
14. Zoning Map LEP 2013	Included - Attached
15. Certificate of Title	Can be viewed upon request, the information in the Certificate of Title is contained in this document.
Compliance with DoP Note PN09-003 - Check List	
16. Reason (Overall) for Change of Classifications	The reclassification of Council's community landholdings is in accordance with Council's Property Strategy which is built upon ensuring adequate and well maintained property infrastructure is available for core Council services. A sustainable property portfolio will meet the diverse needs of the community whilst generating an on-going commercial revenue stream for Council which can be reinvested into improved property assets which are aligned with future service delivery needs.
17. Current Classification	Community
18. Proposed New Classification	Operational
19. Specific Reason for Reclassification	Contains community facility infrastructure not available for use of the general public
20. Council's Ownership	Yes
21. Council's Interest in the Land	Fee Simple
22. Acquisition Details	Transfer
23. Reason for Acquisition	Community facility
24. Agreements Over the Land	No
25. Identification of Gain or Loss from Reclassification	Nil
26. Identify Asset Management Objectives	Council's Property Strategy sets a framework to ensure existing assets are aligned with service delivery objectives and asset use is optimised to reduce cost and improve efficiency. Any divestment of surplus and non-performing assets will provide Council with additional capital for reinvestment into improved property assets aligned with future service delivery needs.
27. Identify any Agreement for Sale or Lease of Land	No
28. Relevant Plan Making Matters Under EP&A Act	All relevant matters including zoning and current and proposed use are included
29. Copy of Practice Note Department of Planning PN09-003	Included – attached to Planning Proposal.
30. Definition of Public Land Check List	 "public land" means any land (including a public reserve) vested in or under the control of the council, but does not include: (a) a public road, or (b) land to which the Crown Lands Act 1989 applies, or (c) a common, or (d) land subject to the Trustees of Schools of Arts Enabling Act 1902, or (e) a regional park under the National Parks and Wildlife Act 1974.
31. Definition of Public Reserve Check List	"public reserve" means: (a) a public park, or

(c) any land dedicated or taken to be dedicated as a public reserve under section 340C or 340D of the Local Government Act 1919, or

(d) any land dedicated or taken to be dedicated under section 49 or 50, or (e) any land vested in the council, and declared to be a public reserve, under section 37AAA of the Crown Lands Consolidation Act 1913, or

(f) any land vested in the council, and declared to be a public reserve, under section 76 of the Crown Lands Act 1989 , or

(g) a Crown reserve that is dedicated or reserved:

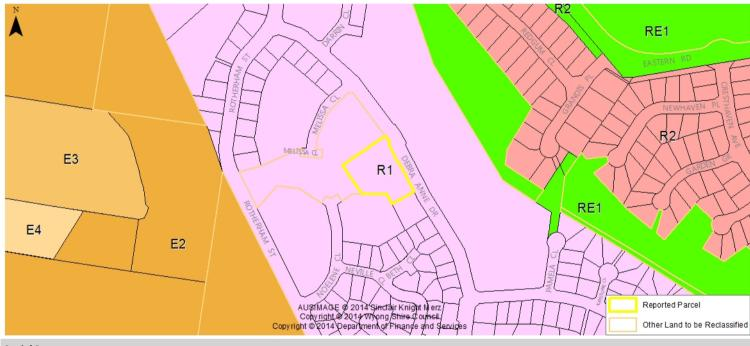
(i) for public recreation or for a public cemetery, or

(ii) for a purpose that is declared to be a purpose that falls within the scope of this definition by means of an order published in the Gazette by the Minister administering the Crown Lands Act 1989,

being a Crown reserve in respect of which a council has been appointed as manager of a reserve trust for the reserve or for which no reserve trust has been established, or

(h) land declared to be a public reserve and placed under the control of a council under section 52 of the State Roads Act 1986 , or

(i) land dedicated as a public reserve and placed under the control of a council under section 159 of the Roads Act 1993



Aerial Image



Property Demographics	
1. Address of Property	Culwulla Park 22W Culwulla Street BERKELEY VALE NSW 2261
2. Land Area (Square Metres)	2466 m2
3. Deposited Plan (DP) No.	Lot 51 DP 28445
4. Certificate of Title / Torrens Numbers	F/I 51/28445
5. Plan of Management (POM) Reference	Plan of Management No. 5 for Sportsgrounds, Parks and General Community Use
6. Land Dedicated Under EP&A Act s.94	Yes
7. Council Resolution Required for s.94 Acquisitions	Nil
8. Acquisition Conditions	Nil
9. Discharges - LGA s.30 Impediments	Yes
10. Current Use	Park, drainage land
11. Proposed Use	Park, drainage land
12. Current Zone: Wyong Shire Council LEP 2013	RE1 Public Recreation
13. Aerial Image	Included - Attached
14. Zoning Map LEP 2013	Included - Attached
15. Certificate of Title	Can be viewed upon request, the information in the Certificate of Title is contained in this document.
Compliance with DoP Note PN09-003 - Check List	
16. Reason (Overall) for Change of Classifications	The reclassification of Council's community landholdings is in accordance with Council's Property Strategy which is built upon ensuring adequate and well maintained property infrastructure is available for core Council services. A sustainable property portfolio will meet the diverse needs of the community whilst generating an on-going commercial revenue stream for Council which can be reinvested into improved property assets which are aligned with future service delivery needs.
17. Current Classification	Community
18. Proposed New Classification	Operational
19. Specific Reason for Reclassification	Drainage land
20. Council's Ownership	Yes
21. Council's Interest in the Land	Fee Simple
22. Acquisition Details	Created in Deposited Plan 28445 as Public Garden and Recreation Space
23. Reason for Acquisition	Drainage
24. Agreements Over the Land	No
25. Identification of Gain or Loss from Reclassification	Nil
26. Identify Asset Management Objectives	Council's Property Strategy sets a framework to ensure existing assets are aligned with service delivery objectives and asset use is optimised to reduce cost and improve efficiency. Any divestment of surplus and non-performing assets will provide Council with additional capital for reinvestment into improved property assets aligned with future service delivery needs.
27. Identify any Agreement for Sale or Lease of Land	No
28. Relevant Plan Making Matters Under EP&A Act	All relevant matters including zoning and current and proposed use are included
29. Copy of Practice Note Department of Planning PN09-003	Included – attached to Planning Proposal.
30. Definition of Public Land Check List	 "public land" means any land (including a public reserve) vested in or under the control of the council, but does not include: (a) a public road, or (b) land to which the Crown Lands Act 1989 applies, or (c) a common, or (d) land subject to the Trustees of Schools of Arts Enabling Act 1902, or (e) a regional park under the National Parks and Wildlife Act 1974.
31. Definition of Public Reserve Check List	"public reserve" means: (a) a public park, or

(c) any land dedicated or taken to be dedicated as a public reserve under section 340C or 340D of the Local Government Act 1919, or

(d) any land dedicated or taken to be dedicated under section 49 or 50, or (e) any land vested in the council, and declared to be a public reserve, under section 37AAA of the Crown Lands Consolidation Act 1913, or

(f) any land vested in the council, and declared to be a public reserve, under section 76 of the Crown Lands Act 1989 , or

(g) a Crown reserve that is dedicated or reserved:

(i) for public recreation or for a public cemetery, or

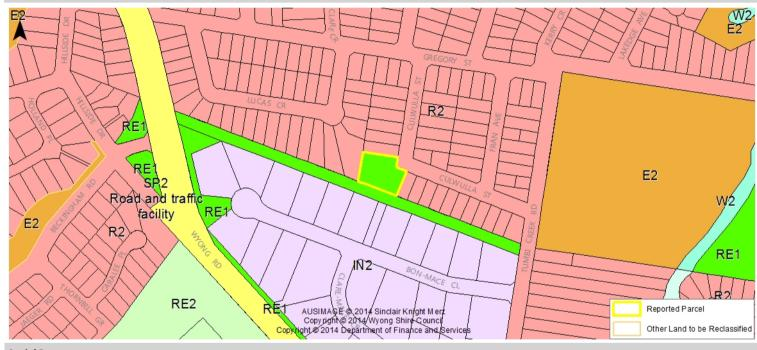
(ii) for a purpose that is declared to be a purpose that falls within the scope of this definition by means of an order published in the Gazette by the Minister administering the Crown Lands Act 1989,

being a Crown reserve in respect of which a council has been appointed as manager of a reserve trust for the reserve or for which no reserve trust has been established, or

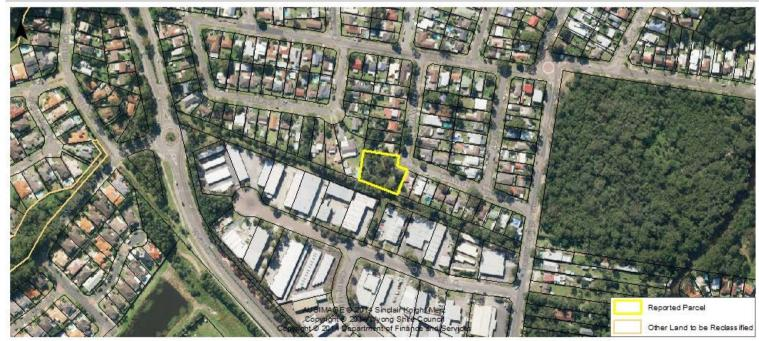
(h) land declared to be a public reserve and placed under the control of a council under section 52 of the State Roads Act 1986 , or

(i) land dedicated as a public reserve and placed under the control of a council under section 159 of the Roads Act 1993

Zoning Map 2013 LEP



Aerial Image



To provide greater flexibility in the management and use of Council's property portfolio, Council is proposing all its 'community' land holdings be classified as 'operational' lands. The legislative requirements set down for the administration of community lands are onerous, restrictive and result in additional cost and resource burden for Council. This additional cost does not translate into improved community or service delivery outcomes but rather curtails Council's capacity to manage its lands efficiently. The reclassification of this land will ensure it can continue to be used and managed for the purpose for which it was acquired, or to enable the lease or disposal of the land. Currently Council has not identified any of the properties for disposal.

Property Demographics

Property Demographics	
1. Address of Property	Berkeley Vale Preschool 26 Kareelah Avenue BERKELEY VALE NSW 2261
2. Land Area (Square Metres)	1885 m2
3. Deposited Plan (DP) No.	Lot 1 DP 788563
4. Certificate of Title / Torrens Numbers	Folio Identifier 1/788563
5. Plan of Management (POM) Reference	Plan of Management No. 5 for Sportsgrounds, Parks and General Community Use
6. Land Dedicated Under EP&A Act s.94	No
7. Council Resolution Required for s.94 Acquisitions	Nil
8. Acquisition Conditions	Nil
9. Discharges - LGA s.30 Impediments	Yes
10. Current Use	Pre-school and Drainage
11. Proposed Use	Pre-school and Drainage
12. Current Zone: Wyong Shire Council LEP 2013	RE1 Public Recreation
13. Aerial Image	Included - Attached
14. Zoning Map LEP 2013	Included - Attached
15. Certificate of Title	Can be viewed upon request, the information in the Certificate of Title is contained in this document.
Compliance with DoP Note PN09-003 - Check List	
16. Reason (Overall) for Change of Classifications	The reclassification of Council's community landholdings is in accordance with Council's Property Strategy which is built upon ensuring adequate and well maintained property infrastructure is available for core Council services. A sustainable property portfolio will meet the diverse needs of the community whilst generating an on-going commercial revenue stream for Council which can be reinvested into improved property assets which are aligned with future service delivery needs.
17. Current Classification	Community
18. Proposed New Classification	Operational
19. Specific Reason for Reclassification	Pre-school and Drainage - functional operation of Council
20. Council's Ownership	Yes
21. Council's Interest in the Land	Fee Simple
22. Acquisition Details	Dedicated in Deposited Plan 28398 as Public Garden and Recreation Space
23. Reason for Acquisition	Sportsground
24. Agreements Over the Land	No
25. Identification of Gain or Loss from Reclassification	Nil
26. Identify Asset Management Objectives	Council's Property Strategy sets a framework to ensure existing assets are aligned with service delivery objectives and asset use is optimised to reduce cost and improve efficiency. Any divestment of surplus and non-performing assets will provide Council with additional capital for reinvestment into improved property assets aligned with future service delivery needs.
27. Identify any Agreement for Sale or Lease of Land	Lease
28. Relevant Plan Making Matters Under EP&A Act	All relevant matters including zoning and current and proposed use are included
29. Copy of Practice Note Department of Planning PN09-003	Included – attached to Planning Proposal.
30. Definition of Public Land Check List	"public land" means any land (including a public reserve) vested in or under the control of the council, but does not include: (a) a public road, or (b) land to which the Crown Lands Act 1989 applies, or (c) a common, or (d) land subject to the Trustees of Schools of Arts Enabling Act 1902, or (e) a regional park under the National Parks and Wildlife Act 1974.
31. Definition of Public Reserve Check List	"public reserve" means: (a) a public park, or

(c) any land dedicated or taken to be dedicated as a public reserve under section 340C or 340D of the Local Government Act 1919, or

(d) any land dedicated or taken to be dedicated under section 49 or 50, or (e) any land vested in the council, and declared to be a public reserve, under section 37AAA of the Crown Lands Consolidation Act 1913, or

(f) any land vested in the council, and declared to be a public reserve, under section 76 of the Crown Lands Act 1989 , or

(g) a Crown reserve that is dedicated or reserved:

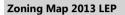
(i) for public recreation or for a public cemetery, or

(ii) for a purpose that is declared to be a purpose that falls within the scope of this definition by means of an order published in the Gazette by the Minister administering the Crown Lands Act 1989,

being a Crown reserve in respect of which a council has been appointed as manager of a reserve trust for the reserve or for which no reserve trust has been established, or

(h) land declared to be a public reserve and placed under the control of a council under section 52 of the State Roads Act 1986 , or

(i) land dedicated as a public reserve and placed under the control of a council under section 159 of the Roads Act 1993





Aerial Image



Property Demographics	
1. Address of Property	Bluebell Park 267 Lakedge Avenue BERKELEY VALE NSW 2261
2. Land Area (Square Metres)	784.1 m2
3. Deposited Plan (DP) No.	Lot 7 DP 28859
4. Certificate of Title / Torrens Numbers	FI 7/28859
5. Plan of Management (POM) Reference	Plan of Management No 5 for Sportsgrounds, Parks and General Community Use
6. Land Dedicated Under EP&A Act s.94	No
7. Council Resolution Required for s.94 Acquisitions	Nil
8. Acquisition Conditions	Nil
9. Discharges - LGA s.30 Impediments	Yes
10. Current Use	Small Park
11. Proposed Use	Small Park
12. Current Zone: Wyong Shire Council LEP 2013	R2 Low Density Residential
13. Aerial Image	Included - Attached
14. Zoning Map LEP 2013	Included - Attached
15. Certificate of Title	Can be viewed upon request, the information in the Certificate of Title is contained in this document.
Compliance with DoP Note PN09-003 - Check List	
16. Reason (Overall) for Change of Classifications	The reclassification of Council's community landholdings is in accordance with Council's Property Strategy which is built upon ensuring adequate and well maintained property infrastructure is available for core Council services. A sustainable property portfolio will meet the diverse needs of the community whilst generating an on-going commercial revenue stream for Council which can be reinvested into improved property assets which are aligned with future service delivery needs.
17. Current Classification	Community
18. Proposed New Classification	Operational
19. Specific Reason for Reclassification	Small Park
20. Council's Ownership	Yes
21. Council's Interest in the Land	Fee Simple
22. Acquisition Details	Transfer
23. Reason for Acquisition	Small Park
24. Agreements Over the Land	No
25. Identification of Gain or Loss from Reclassification	Nil
26. Identify Asset Management Objectives	Council's Property Strategy sets a framework to ensure existing assets are aligned with service delivery objectives and asset use is optimised to reduce cost and improve efficiency. Any divestment of surplus and non-performing assets will provide Council with additional capital for reinvestment into improved property assets aligned with future service delivery needs.
27. Identify any Agreement for Sale or Lease of Land	No
28. Relevant Plan Making Matters Under EP&A Act	All relevant matters including zoning and current and proposed use are included
29. Copy of Practice Note Department of Planning PN09-003	Included – attached to Planning Proposal.
30. Definition of Public Land Check List	 "public land" means any land (including a public reserve) vested in or under the control of the council, but does not include: (a) a public road, or (b) land to which the Crown Lands Act 1989 applies, or (c) a common, or (d) land subject to the Trustees of Schools of Arts Enabling Act 1902, or (e) a regional park under the National Parks and Wildlife Act 1974.
31. Definition of Public Reserve Check List	"public reserve" means: (a) a public park, or

(c) any land dedicated or taken to be dedicated as a public reserve under section 340C or 340D of the Local Government Act 1919, or

(d) any land dedicated or taken to be dedicated under section 49 or 50, or (e) any land vested in the council, and declared to be a public reserve, under section 37AAA of the Crown Lands Consolidation Act 1913, or

(f) any land vested in the council, and declared to be a public reserve, under section 76 of the Crown Lands Act 1989 , or

(g) a Crown reserve that is dedicated or reserved:

(i) for public recreation or for a public cemetery, or

(ii) for a purpose that is declared to be a purpose that falls within the scope of this definition by means of an order published in the Gazette by the Minister administering the Crown Lands Act 1989,

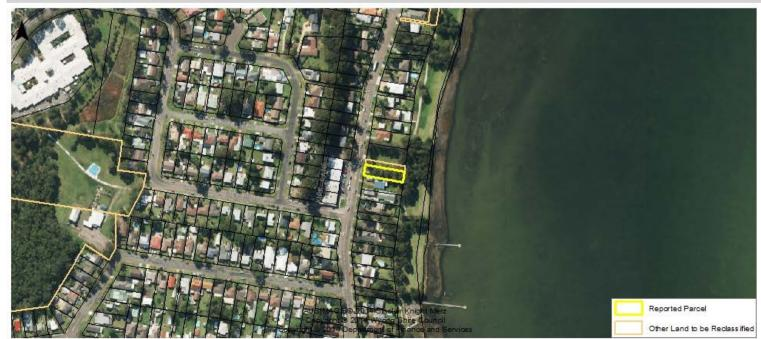
being a Crown reserve in respect of which a council has been appointed as manager of a reserve trust for the reserve or for which no reserve trust has been established, or

(h) land declared to be a public reserve and placed under the control of a council under section 52 of the State Roads Act 1986 , or

(i) land dedicated as a public reserve and placed under the control of a council under section 159 of the Roads Act 1993



Aerial Image



Property Demographics	
1. Address of Property	Bluebell Park 269 Lakedge Avenue BERKELEY VALE NSW 2261
2. Land Area (Square Metres)	386 m2
3. Deposited Plan (DP) No.	Lot 108 DP 628381
4. Certificate of Title / Torrens Numbers	FI 108/628381
5. Plan of Management (POM) Reference	Plan of Management No 10 for Natural Areas
6. Land Dedicated Under EP&A Act s.94	No
7. Council Resolution Required for s.94 Acquisitions	Nil
8. Acquisition Conditions	Nil
9. Discharges - LGA s.30 Impediments	No
10. Current Use	Small Park
11. Proposed Use	Small Park
12. Current Zone: Wyong Shire Council LEP 2013	R2 Low Density Residential
13. Aerial Image	Included - Attached
14. Zoning Map LEP 2013	Included - Attached
15. Certificate of Title	Can be viewed upon request, the information in the Certificate of Title is contained in this document.
Compliance with DoP Note PN09-003 - Check List	
16. Reason (Overall) for Change of Classifications	The reclassification of Council's community landholdings is in accordance with Council's Property Strategy which is built upon ensuring adequate and well maintained property infrastructure is available for core Council services. A sustainable property portfolio will meet the diverse needs of the community whilst generating an on-going commercial revenue stream for Council which can be reinvested into improved property assets which are aligned with future service delivery needs.
17. Current Classification	Community
18. Proposed New Classification	Operational
19. Specific Reason for Reclassification	Small Park
20. Council's Ownership	Yes
21. Council's Interest in the Land	Fee Simple
22. Acquisition Details	Transfer
23. Reason for Acquisition	Small Park
24. Agreements Over the Land	No
25. Identification of Gain or Loss from Reclassification	Nil
26. Identify Asset Management Objectives	Council's Property Strategy sets a framework to ensure existing assets are aligned with service delivery objectives and asset use is optimised to reduce cost and improve efficiency. Any divestment of surplus and non-performing assets will provide Council with additional capital for reinvestment into improved property assets aligned with future service delivery needs.
27. Identify any Agreement for Sale or Lease of Land	No
28. Relevant Plan Making Matters Under EP&A Act	All relevant matters including zoning and current and proposed use are included
29. Copy of Practice Note Department of Planning PN09-003	Included – attached to Planning Proposal.
30. Definition of Public Land Check List	 "public land" means any land (including a public reserve) vested in or under the control of the council, but does not include: (a) a public road, or (b) land to which the Crown Lands Act 1989 applies, or (c) a common, or (d) land subject to the Trustees of Schools of Arts Enabling Act 1902, or (e) a regional park under the National Parks and Wildlife Act 1974.
31. Definition of Public Reserve Check List	"public reserve" means: (a) a public park, or (b) any land conveyed or transferred to the council under section 340A of the

Local Government Act 1919 , or

(c) any land dedicated or taken to be dedicated as a public reserve under section 340C or 340D of the Local Government Act 1919, or

(d) any land dedicated or taken to be dedicated under section 49 or 50, or (e) any land vested in the council, and declared to be a public reserve, under section 37AAA of the Crown Lands Consolidation Act 1913, or

(f) any land vested in the council, and declared to be a public reserve, under section 76 of the Crown Lands Act 1989 , or

(g) a Crown reserve that is dedicated or reserved:

(i) for public recreation or for a public cemetery, or

(ii) for a purpose that is declared to be a purpose that falls within the scope of this definition by means of an order published in the Gazette by the Minister administering the Crown Lands Act 1989,

being a Crown reserve in respect of which a council has been appointed as manager of a reserve trust for the reserve or for which no reserve trust has been established, or

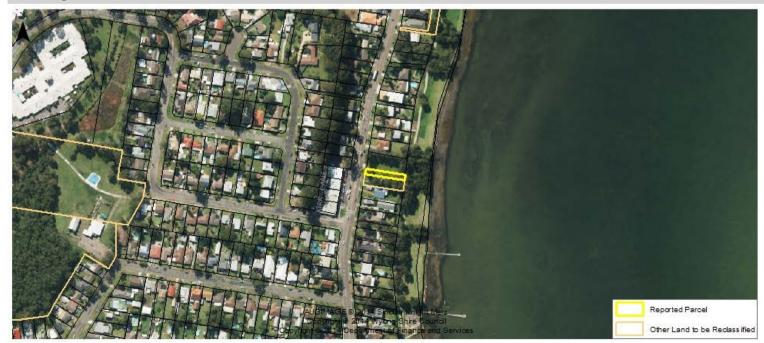
(h) land declared to be a public reserve and placed under the control of a council under section 52 of the State Roads Act 1986 , or

(i) land dedicated as a public reserve and placed under the control of a council under section 159 of the Roads Act 1993

Zoning Map 2013 LEP



Aerial Image



Property Demographics	
1. Address of Property	8W Vanessa Road BERKELEY VALE NSW 2261
2. Land Area (Square Metres)	1568.1 m2
3. Deposited Plan (DP) No.	Lot 44 DP 27869, Lot 16 DP 240853
4. Certificate of Title / Torrens Numbers	Folio Identifier 44/27869, Lot 16/240853 being Vol 11601 Fol 224
5. Plan of Management (POM) Reference	Plan of Management No. 5 for Sportsgrounds, Parks and General Community Use
6. Land Dedicated Under EP&A Act s.94	No
7. Council Resolution Required for s.94 Acquisitions	Nil
8. Acquisition Conditions	Nil
9. Discharges - LGA s.30 Impediments	Yes
10. Current Use	Drainage
11. Proposed Use	Drainage
12. Current Zone: Wyong Shire Council LEP 2013	RE1 Public Recreation, E3 Environmental Management
13. Aerial Image	Included - Attached
14. Zoning Map LEP 2013	Included - Attached
15. Certificate of Title	Can be viewed upon request, the information in the Certificate of Title is contained in this document.
Compliance with DoP Note PN09-003 - Check List	
16. Reason (Overall) for Change of Classifications	The reclassification of Council's community landholdings is in accordance with Council's Property Strategy which is built upon ensuring adequate and well maintained property infrastructure is available for core Council services. A sustainable property portfolio will meet the diverse needs of the community whilst generating an on-going commercial revenue stream for Council which can be reinvested into improved property assets which are aligned with future service delivery needs.
17. Current Classification	Community
18. Proposed New Classification	Operational
19. Specific Reason for Reclassification	Drainage - functional operation of Council
20. Council's Ownership	Yes
21. Council's Interest in the Land	Fee Simple
22. Acquisition Details	Transfer, Dedicated in Deposited Plan 240853 as Public Reserve
23. Reason for Acquisition	Public Garden and Recreation Space, Public Reserve
24. Agreements Over the Land	No
25. Identification of Gain or Loss from Reclassification	Nil
26. Identify Asset Management Objectives	Council's Property Strategy sets a framework to ensure existing assets are aligned with service delivery objectives and asset use is optimised to reduce cost and improve efficiency. Any divestment of surplus and non-performing assets will provide Council with additional capital for reinvestment into improved property assets aligned with future service delivery needs.
27. Identify any Agreement for Sale or Lease of Land	No
28. Relevant Plan Making Matters Under EP&A Act	All relevant matters including zoning and current and proposed use are included
29. Copy of Practice Note Department of Planning PN09-003	Included – attached to Planning Proposal.
30. Definition of Public Land Check List	 "public land" means any land (including a public reserve) vested in or under the control of the council, but does not include: (a) a public road, or (b) land to which the Crown Lands Act 1989 applies, or (c) a common, or (d) land subject to the Trustees of Schools of Arts Enabling Act 1902, or (e) a regional park under the National Parks and Wildlife Act 1974.
31. Definition of Public Reserve Check List	"public reserve" means: (a) a public park, or

(c) any land dedicated or taken to be dedicated as a public reserve under section 340C or 340D of the Local Government Act 1919, or

(d) any land dedicated or taken to be dedicated under section 49 or 50, or (e) any land vested in the council, and declared to be a public reserve, under section 37AAA of the Crown Lands Consolidation Act 1913, or

(f) any land vested in the council, and declared to be a public reserve, under section 76 of the Crown Lands Act 1989 , or

(g) a Crown reserve that is dedicated or reserved:

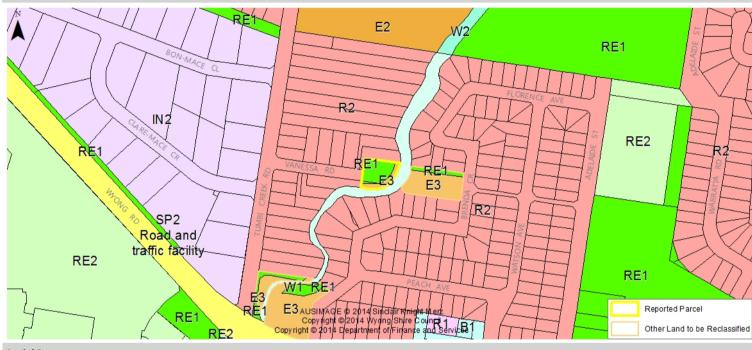
(i) for public recreation or for a public cemetery, or

(ii) for a purpose that is declared to be a purpose that falls within the scope of this definition by means of an order published in the Gazette by the Minister administering the Crown Lands Act 1989,

being a Crown reserve in respect of which a council has been appointed as manager of a reserve trust for the reserve or for which no reserve trust has been established, or

(h) land declared to be a public reserve and placed under the control of a council under section 52 of the State Roads Act 1986 , or

(i) land dedicated as a public reserve and placed under the control of a council under section 159 of the Roads Act 1993



Aerial Image



Property Demographics	
1. Address of Property	Kurraba Oval 18W Kurraba Parade BERKELEY VALE NSW 2261
2. Land Area (Square Metres)	29860 m2
3. Deposited Plan (DP) No.	Lot 2 DP 788563
4. Certificate of Title / Torrens Numbers	Folio Identifier 2/788563
5. Plan of Management (POM) Reference	Plan of Management No. 5 for Sportsgrounds, Parks and General Community Use
6. Land Dedicated Under EP&A Act s.94	No
7. Council Resolution Required for s.94 Acquisitions	Nil
8. Acquisition Conditions	Nil
9. Discharges - LGA s.30 Impediments	Yes
10. Current Use	Sportsground, Community Hall, Drainage Detension Basin
11. Proposed Use	Sportsground, Community Hall, Drainage Detension Basin
12. Current Zone: Wyong Shire Council LEP 2013	RE1 Public Recreation
13. Aerial Image	Included - Attached
14. Zoning Map LEP 2013	Included - Attached
15. Certificate of Title	Can be viewed upon request, the information in the Certificate of Title is contained in this document.
Compliance with DoP Note PN09-003 - Check List	
16. Reason (Overall) for Change of Classifications	The reclassification of Council's community landholdings is in accordance with Council's Property Strategy which is built upon ensuring adequate and well maintained property infrastructure is available for core Council services. A sustainable property portfolio will meet the diverse needs of the community whilst generating an on-going commercial revenue stream for Council which can be reinvested into improved property assets which are aligned with future service delivery needs.
17. Current Classification	Community
18. Proposed New Classification	Operational
19. Specific Reason for Reclassification	Sportsground, Community Hall, Drainage Detension Basin - funcitonal operations of Council
20. Council's Ownership	Yes
21. Council's Interest in the Land	Fee Simple
22. Acquisition Details	Dedicated in Deposited Plan 28398 as Public Garden and Recreation Space
23. Reason for Acquisition	Sportsground and Drainage
24. Agreements Over the Land	No
25. Identification of Gain or Loss from Reclassification	Nil
26. Identify Asset Management Objectives	Council's Property Strategy sets a framework to ensure existing assets are aligned with service delivery objectives and asset use is optimised to reduce cost and improve efficiency. Any divestment of surplus and non-performing assets will provide Council with additional capital for reinvestment into improved property assets aligned with future service delivery needs.
27. Identify any Agreement for Sale or Lease of Land	No
28. Relevant Plan Making Matters Under EP&A Act	All relevant matters including zoning and current and proposed use are included
29. Copy of Practice Note Department of Planning PN09-003	Included – attached to Planning Proposal.
30. Definition of Public Land Check List	 "public land" means any land (including a public reserve) vested in or under the control of the council, but does not include: (a) a public road, or (b) land to which the Crown Lands Act 1989 applies, or (c) a common, or (d) land subject to the Trustees of Schools of Arts Enabling Act 1902, or (e) a regional park under the National Parks and Wildlife Act 1974.
31. Definition of Public Reserve Check List	"public reserve" means:

(a) a public park, or (b) any land conveyed or transferred to the council under section 340A of the Local Government Act 1919, or (c) any land dedicated or taken to be dedicated as a public reserve under section 340C or 340D of the Local Government Act 1919, or (d) any land dedicated or taken to be dedicated under section 49 or 50, or (e) any land vested in the council, and declared to be a public reserve, under section 37AAA of the Crown Lands Consolidation Act 1913, or (f) any land vested in the council, and declared to be a public reserve, under section 76 of the Crown Lands Act 1989, or (g) a Crown reserve that is dedicated or reserved: (i) for public recreation or for a public cemetery, or (ii) for a purpose that is declared to be a purpose that falls within the scope of this definition by means of an order published in the Gazette by the Minister administering the Crown Lands Act 1989, being a Crown reserve in respect of which a council has been appointed as manager of a reserve trust for the reserve or for which no reserve trust has been established, or (h) land declared to be a public reserve and placed under the control of a council under section 52 of the State Roads Act 1986, or (i) land dedicated as a public reserve and placed under the control of a council under section 159 of the Roads Act 1993



Aerial Image



Property Demographics	
1. Address of Property	51W Bundilla Parade BERKELEY VALE NSW 2261
2. Land Area (Square Metres)	11920 m2
3. Deposited Plan (DP) No.	Lot 210 DP 819184
4. Certificate of Title / Torrens Numbers	Folio Identifier 210/819184
5. Plan of Management (POM) Reference	Plan of Management No. 10 for Natural Areas
6. Land Dedicated Under EP&A Act s.94	No
7. Council Resolution Required for s.94 Acquisitions	Nil
8. Acquisition Conditions	Nil
9. Discharges - LGA s.30 Impediments	No
10. Current Use	Bushland and drainage
11. Proposed Use	Bushland and drainage
12. Current Zone: Wyong Shire Council LEP 2013	E2 Environmental Conservation RE1 Public Recreation
13. Aerial Image	Included - Attached
14. Zoning Map LEP 2013	Included - Attached
15. Certificate of Title	Can be viewed upon request, the information in the Certificate of Title is contained in this document.
Compliance with DoP Note PN09-003 - Check List	
16. Reason (Overall) for Change of Classifications	The reclassification of Council's community landholdings is in accordance with Council's Property Strategy which is built upon ensuring adequate and well maintained property infrastructure is available for core Council services. A sustainable property portfolio will meet the diverse needs of the community whilst generating an on-going commercial revenue stream for Council which can be reinvested into improved property assets which are aligned with future service delivery needs.
17. Current Classification	Community
18. Proposed New Classification	Operational
19. Specific Reason for Reclassification	Functional operations of Council
20. Council's Ownership	Yes
21. Council's Interest in the Land	Fee Simple
22. Acquisition Details	Transfer
23. Reason for Acquisition	Bushland and Drainage
24. Agreements Over the Land	No
25. Identification of Gain or Loss from Reclassification	Nil
26. Identify Asset Management Objectives	Council's Property Strategy sets a framework to ensure existing assets are aligned with service delivery objectives and asset use is optimised to reduce cost and improve efficiency. Any divestment of surplus and non-performing assets will provide Council with additional capital for reinvestment into improved property assets aligned with future service delivery needs.
27. Identify any Agreement for Sale or Lease of Land	No
28. Relevant Plan Making Matters Under EP&A Act	All relevant matters including zoning and current and proposed use are included
29. Copy of Practice Note Department of Planning PN09-003	Included – attached to Planning Proposal.
30. Definition of Public Land Check List	 "public land" means any land (including a public reserve) vested in or under the control of the council, but does not include: (a) a public road, or (b) land to which the Crown Lands Act 1989 applies, or (c) a common, or (d) land subject to the Trustees of Schools of Arts Enabling Act 1902, or (e) a regional park under the National Parks and Wildlife Act 1974.
31. Definition of Public Reserve Check List	"public reserve" means: (a) a public park, or

(c) any land dedicated or taken to be dedicated as a public reserve under section 340C or 340D of the Local Government Act 1919, or

(d) any land dedicated or taken to be dedicated under section 49 or 50, or (e) any land vested in the council, and declared to be a public reserve, under section 37AAA of the Crown Lands Consolidation Act 1913, or

(f) any land vested in the council, and declared to be a public reserve, under section 76 of the Crown Lands Act 1989 , or

(g) a Crown reserve that is dedicated or reserved:

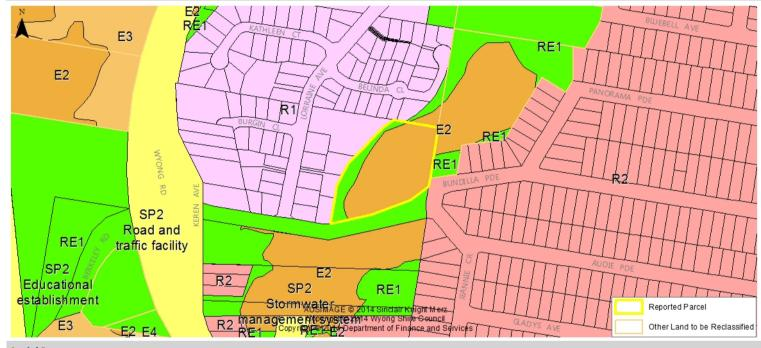
(i) for public recreation or for a public cemetery, or

(ii) for a purpose that is declared to be a purpose that falls within the scope of this definition by means of an order published in the Gazette by the Minister administering the Crown Lands Act 1989,

being a Crown reserve in respect of which a council has been appointed as manager of a reserve trust for the reserve or for which no reserve trust has been established, or

(h) land declared to be a public reserve and placed under the control of a council under section 52 of the State Roads Act 1986 , or

(i) land dedicated as a public reserve and placed under the control of a council under section 159 of the Roads Act 1993



Aerial Image



Property Demographics	
1. Address of Property	Myrtle Brush Park 33W Panorama Parade BERKELEY VALE NSW 2261
2. Land Area (Square Metres)	19780 m2
3. Deposited Plan (DP) No.	Lot 123 DP 27299
4. Certificate of Title / Torrens Numbers	Lot 123/27299 being Vol 7541 Fol 165 being Auto Consol 7541-165
5. Plan of Management (POM) Reference	Plan of Management No. 5 for Sportsgrounds, Parks and General Community Use
6. Land Dedicated Under EP&A Act s.94	No
7. Council Resolution Required for s.94 Acquisitions	Nil
8. Acquisition Conditions	Nil
9. Discharges - LGA s.30 Impediments	Yes
10. Current Use	Park, Drainage and Community Buildings
11. Proposed Use	Park, Drainage and Community Buildings
12. Current Zone: Wyong Shire Council LEP 2013	RE1 Public Recreation, E2 Environmental Conservation
13. Aerial Image	Included - Attached
14. Zoning Map LEP 2013	Included - Attached
15. Certificate of Title	Can be viewed upon request, the information in the Certificate of Title is contained in this document.
Compliance with DoP Note PN09-003 - Check List	
16. Reason (Overall) for Change of Classifications	The reclassification of Council's community landholdings is in accordance with Council's Property Strategy which is built upon ensuring adequate and well maintained property infrastructure is available for core Council services. A sustainable property portfolio will meet the diverse needs of the community whilst generating an on-going commercial revenue stream for Council which can be reinvested into improved property assets which are aligned with future service delivery needs.
17. Current Classification	Community
18. Proposed New Classification	Operational
19. Specific Reason for Reclassification	Park, Community Buildings and Drainage - functional operations of Council
20. Council's Ownership	Yes
21. Council's Interest in the Land	Fee Simple
22. Acquisition Details	Dedicated in Deposited Plan 27299 as Public Garden and Recreation Space
23. Reason for Acquisition	Park and Drainage
24. Agreements Over the Land	No
25. Identification of Gain or Loss from Reclassification	Nil
26. Identify Asset Management Objectives	Council's Property Strategy sets a framework to ensure existing assets are aligned with service delivery objectives and asset use is optimised to reduce cost and improve efficiency. Any divestment of surplus and non-performing assets will provide Council with additional capital for reinvestment into improved property assets aligned with future service delivery needs.
27. Identify any Agreement for Sale or Lease of Land	Lease
28. Relevant Plan Making Matters Under EP&A Act	All relevant matters including zoning and current and proposed use are included
29. Copy of Practice Note Department of Planning PN09-003	Included – attached to Planning Proposal.
30. Definition of Public Land Check List	 "public land" means any land (including a public reserve) vested in or under the control of the council, but does not include: (a) a public road, or (b) land to which the Crown Lands Act 1989 applies, or (c) a common, or (d) land subject to the Trustees of Schools of Arts Enabling Act 1902, or (e) a regional park under the National Parks and Wildlife Act 1974.
31. Definition of Public Reserve Check List	"public reserve" means: (a) a public park, or

(c) any land dedicated or taken to be dedicated as a public reserve under section 340C or 340D of the Local Government Act 1919, or

(d) any land dedicated or taken to be dedicated under section 49 or 50, or (e) any land vested in the council, and declared to be a public reserve, under section 37AAA of the Crown Lands Consolidation Act 1913, or

(f) any land vested in the council, and declared to be a public reserve, under section 76 of the Crown Lands Act 1989 , or

(g) a Crown reserve that is dedicated or reserved:


(i) for public recreation or for a public cemetery, or

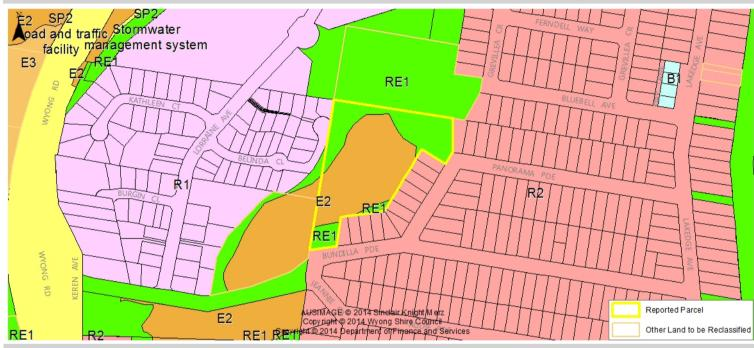
(ii) for a purpose that is declared to be a purpose that falls within the scope of this definition by means of an order published in the Gazette by the Minister administering the Crown Lands Act 1989,

being a Crown reserve in respect of which a council has been appointed as manager of a reserve trust for the reserve or for which no reserve trust has been established, or

(h) land declared to be a public reserve and placed under the control of a council under section 52 of the State Roads Act 1986 , or

(i) land dedicated as a public reserve and placed under the control of a council under section 159 of the Roads Act 1993





Aerial Image

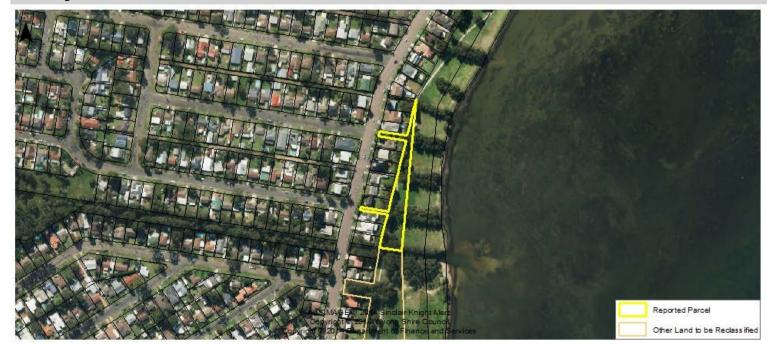


Property Demographics	
1. Address of Property	343W Lakedge Avenue BERKELEY VALE NSW 2261
2. Land Area (Square Metres)	3332.4 m2
3. Deposited Plan (DP) No.	Lot 319 DP 222243
4. Certificate of Title / Torrens Numbers	Lot 319/222243 being Vol 9750 Fol 200
5. Plan of Management (POM) Reference	Plan of Management No. 5 for Sportsgrounds, Parks and General Community Use
6. Land Dedicated Under EP&A Act s.94	No
7. Council Resolution Required for s.94 Acquisitions	Nil
8. Acquisition Conditions	Nil
9. Discharges - LGA s.30 Impediments	Yes
10. Current Use	Vacant land, Drainage and sewer rising main
11. Proposed Use	Vacant Land, Drainage and sewer rising main
12. Current Zone: Wyong Shire Council LEP 2013	E3 Environmental Management R2 Low Density Residential RE1 Public Recreation
13. Aerial Image	Included - Attached
14. Zoning Map LEP 2013	Included - Attached
15. Certificate of Title	Can be viewed upon request, the information in the Certificate of Title is contained in this document.
Compliance with DoP Note PN09-003 - Check List	
16. Reason (Overall) for Change of Classifications	The reclassification of Council's community landholdings is in accordance with Council's Property Strategy which is built upon ensuring adequate and well maintained property infrastructure is available for core Council services. A sustainable property portfolio will meet the diverse needs of the community whilst generating an on-going commercial revenue stream for Council which can be reinvested into improved property assets which are aligned with future service delivery needs.
17. Current Classification	Community
18. Proposed New Classification	Operational
19. Specific Reason for Reclassification	Functional operations of Council
20. Council's Ownership	Yes
21. Council's Interest in the Land	Fee Simple
22. Acquisition Details	Created in Deposited Plan 222243
23. Reason for Acquisition	Vacant Land; Drainage, and sewer rising main
24. Agreements Over the Land	No
25. Identification of Gain or Loss from Reclassification	Nil
26. Identify Asset Management Objectives	Council's Property Strategy sets a framework to ensure existing assets are aligned with service delivery objectives and asset use is optimised to reduce cost and improve efficiency. Any divestment of surplus and non-performing assets will provide Council with additional capital for reinvestment into improved property assets aligned with future service delivery needs.
27. Identify any Agreement for Sale or Lease of Land	No
28. Relevant Plan Making Matters Under EP&A Act	All relevant matters including zoning and current and proposed use are included
29. Copy of Practice Note Department of Planning PN09-003	Included – attached to Planning Proposal.
30. Definition of Public Land Check List	 "public land" means any land (including a public reserve) vested in or under the control of the council, but does not include: (a) a public road, or (b) land to which the Crown Lands Act 1989 applies, or (c) a common, or (d) land subject to the Trustees of Schools of Arts Enabling Act 1902, or (e) a regional park under the National Parks and Wildlife Act 1974.

31. Definition of Public Reserve Check List "public reserve" means: (a) a public park, or (b) any land conveyed or transferred to the council under section 340A of the Local Government Act 1919, or (c) any land dedicated or taken to be dedicated as a public reserve under section 340C or 340D of the Local Government Act 1919, or (d) any land dedicated or taken to be dedicated under section 49 or 50, or (e) any land vested in the council, and declared to be a public reserve, under section 37AAA of the Crown Lands Consolidation Act 1913, or (f) any land vested in the council, and declared to be a public reserve, under section 76 of the Crown Lands Act 1989, or (g) a Crown reserve that is dedicated or reserved: (i) for public recreation or for a public cemetery, or (ii) for a purpose that is declared to be a purpose that falls within the scope of this definition by means of an order published in the Gazette by the Minister administering the Crown Lands Act 1989, being a Crown reserve in respect of which a council has been appointed as manager of a reserve trust for the reserve or for which no reserve trust has been established, or (h) land declared to be a public reserve and placed under the control of a council under section 52 of the State Roads Act 1986, or (i) land dedicated as a public reserve and placed under the control of a council under section 159 of the Roads Act 1993 Zoning Map 2013 LEP



Aerial Image



Property Demographics	
1. Address of Property	30 Hereford Street BERKELEY VALE NSW 2261
2. Land Area (Square Metres)	3900 m2
3. Deposited Plan (DP) No.	Lot 132 DP 778690
4. Certificate of Title / Torrens Numbers	Folio Identifier 132/778690
5. Plan of Management (POM) Reference	Plan of Management No. 5 for Sportsgrounds, Parks and General Community Use
6. Land Dedicated Under EP&A Act s.94	No
7. Council Resolution Required for s.94 Acquisitions	Nil
8. Acquisition Conditions	Nil
9. Discharges - LGA s.30 Impediments	Yes
10. Current Use	Drainage
11. Proposed Use	Drainage
12. Current Zone: Wyong Shire Council LEP 2013	RE1 Public Recreation, E2 Environmental Conservation
13. Aerial Image	Included - Attached
14. Zoning Map LEP 2013	Included - Attached
15. Certificate of Title	Can be viewed upon request, the information in the Certificate of Title is contained in this document.
Compliance with DoP Note PN09-003 - Check List	
16. Reason (Overall) for Change of Classifications	The reclassification of Council's community landholdings is in accordance with Council's Property Strategy which is built upon ensuring adequate and well maintained property infrastructure is available for core Council services. A sustainable property portfolio will meet the diverse needs of the community whilst generating an on-going commercial revenue stream for Council which can be reinvested into improved property assets which are aligned with future service delivery needs.
17. Current Classification	Community
18. Proposed New Classification	Operational
19. Specific Reason for Reclassification	Drainage - funcitoinal operation of Council
20. Council's Ownership	Yes
21. Council's Interest in the Land	Fee Simple
22. Acquisition Details	Created in Deposited Plan 778690 as Drainage Reserve
23. Reason for Acquisition	Drainage Reserve
24. Agreements Over the Land	No
25. Identification of Gain or Loss from Reclassification	Nil
26. Identify Asset Management Objectives	Council's Property Strategy sets a framework to ensure existing assets are aligned with service delivery objectives and asset use is optimised to reduce cost and improve efficiency. Any divestment of surplus and non-performing assets will provide Council with additional capital for reinvestment into improved property assets aligned with future service delivery needs.
27. Identify any Agreement for Sale or Lease of Land	No
28. Relevant Plan Making Matters Under EP&A Act	All relevant matters including zoning and current and proposed use are included
29. Copy of Practice Note Department of Planning PN09-003	Included – attached to Planning Proposal.
30. Definition of Public Land Check List	 "public land" means any land (including a public reserve) vested in or under the control of the council, but does not include: (a) a public road, or (b) land to which the Crown Lands Act 1989 applies, or (c) a common, or (d) land subject to the Trustees of Schools of Arts Enabling Act 1902, or (e) a regional park under the National Parks and Wildlife Act 1974.
31. Definition of Public Reserve Check List	"public reserve" means: (a) a public park, or

(c) any land dedicated or taken to be dedicated as a public reserve under section 340C or 340D of the Local Government Act 1919, or

(d) any land dedicated or taken to be dedicated under section 49 or 50, or (e) any land vested in the council, and declared to be a public reserve, under section 37AAA of the Crown Lands Consolidation Act 1913, or

(f) any land vested in the council, and declared to be a public reserve, under section 76 of the Crown Lands Act 1989 , or

(g) a Crown reserve that is dedicated or reserved:

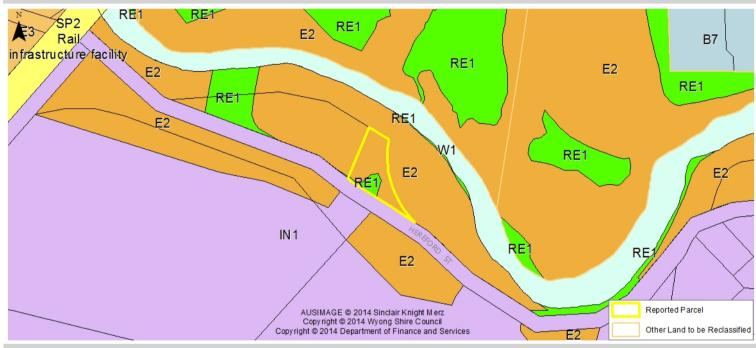
(i) for public recreation or for a public cemetery, or

(ii) for a purpose that is declared to be a purpose that falls within the scope of this definition by means of an order published in the Gazette by the Minister administering the Crown Lands Act 1989,

being a Crown reserve in respect of which a council has been appointed as manager of a reserve trust for the reserve or for which no reserve trust has been established, or

(h) land declared to be a public reserve and placed under the control of a council under section 52 of the State Roads Act 1986 , or

(i) land dedicated as a public reserve and placed under the control of a council under section 159 of the Roads Act 1993



Aerial Image



To provide greater flexibility in the management and use of Council's property portfolio, Council is proposing all its 'community' land holdings be classified as 'operational' lands. The legislative requirements set down for the administration of community lands are onerous, restrictive and result in additional cost and resource burden for Council. This additional cost does not translate into improved community or service delivery outcomes but rather curtails Council's capacity to manage its lands efficiently. The reclassification of this land will ensure it can continue to be used and managed for the purpose for which it was acquired, or to enable the lease or disposal of the land. Currently Council has not identified any of the properties for disposal.

Property Demographics	
1. Address of Property	5W Keveer Close BERKELEY VALE NSW 2261
2. Land Area (Square Metres)	4344 m2
3. Deposited Plan (DP) No.	Lot 25 DP 716351
4. Certificate of Title / Torrens Numbers	F/I 25/716351
5. Plan of Management (POM) Reference	Plan of Management No. 5 for Sportsgrounds, Parks and General Community Use
6. Land Dedicated Under EP&A Act s.94	Yes
7. Council Resolution Required for s.94 Acquisitions	Nil
8. Acquisition Conditions	Nil
9. Discharges - LGA s.30 Impediments	Yes
10. Current Use	Vacant land, water utilities
11. Proposed Use	Vacant land, water utilities
12. Current Zone: Wyong Shire Council LEP 2013	RE1 Public Recreation
13. Aerial Image	Included - Attached
14. Zoning Map LEP 2013	Included - Attached
15. Certificate of Title	Can be viewed upon request, the information in the Certificate of Title is contained in this document.
Compliance with DoP Note PN09-003 - Check List	
16. Reason (Overall) for Change of Classifications	The reclassification of Council's community landholdings is in accordance with Council's Property Strategy which is built upon ensuring adequate and well maintained property infrastructure is available for core Council services. A sustainable property portfolio will meet the diverse needs of the community whilst generating an on-going commercial revenue stream for Council which can be reinvested into improved property assets which are aligned with future service delivery needs.
17. Current Classification	Community
18. Proposed New Classification	Operational
19. Specific Reason for Reclassification	Vacant Land,
20. Council's Ownership	Yes
21. Council's Interest in the Land	Fee Simple
22. Acquisition Details	Created in Deposited Plan 716351 as Public Reserve
23. Reason for Acquisition	Vacant Land - Water utilities
24. Agreements Over the Land	No
25. Identification of Gain or Loss from Reclassification	Nil
26. Identify Asset Management Objectives	Council's Property Strategy sets a framework to ensure existing assets are aligned with service delivery objectives and asset use is optimised to reduce cost and improve efficiency. Any divestment of surplus and non-performing assets will provide Council with additional capital for reinvestment into improved property assets aligned with future service delivery needs.
27. Identify any Agreement for Sale or Lease of Land	No
28. Relevant Plan Making Matters Under EP&A Act	All relevant matters including zoning and current and proposed use are included
29. Copy of Practice Note Department of Planning PN09-003	Included – attached to Planning Proposal.
30. Definition of Public Land Check List	 "public land" means any land (including a public reserve) vested in or under the control of the council, but does not include: (a) a public road, or (b) land to which the Crown Lands Act 1989 applies, or (c) a common, or (d) land subject to the Trustees of Schools of Arts Enabling Act 1902, or (e) a regional park under the National Parks and Wildlife Act 1974.
31. Definition of Public Reserve Check List	"public reserve" means: (a) a public park, or

(c) any land dedicated or taken to be dedicated as a public reserve under section 340C or 340D of the Local Government Act 1919, or

(d) any land dedicated or taken to be dedicated under section 49 or 50, or (e) any land vested in the council, and declared to be a public reserve, under section 37AAA of the Crown Lands Consolidation Act 1913, or

(f) any land vested in the council, and declared to be a public reserve, under section 76 of the Crown Lands Act 1989 , or

(g) a Crown reserve that is dedicated or reserved:

(i) for public recreation or for a public cemetery, or

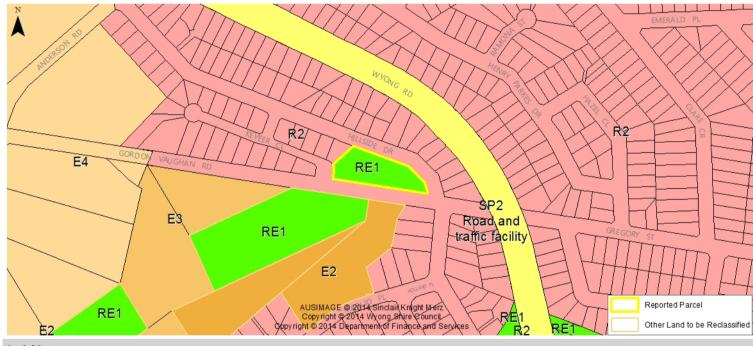
(ii) for a purpose that is declared to be a purpose that falls within the scope of this definition by means of an order published in the Gazette by the Minister administering the Crown Lands Act 1989,

being a Crown reserve in respect of which a council has been appointed as manager of a reserve trust for the reserve or for which no reserve trust has been established, or

(h) land declared to be a public reserve and placed under the control of a council under section 52 of the State Roads Act 1986 , or

(i) land dedicated as a public reserve and placed under the control of a council under section 159 of the Roads Act 1993

Zoning Map 2013 LEP



Aerial Image



Property Demographics	
1. Address of Property	67 Grevillea Cres BERKELEY VALE NSW 2261
2. Land Area (Square Metres)	4346.7 m2
3. Deposited Plan (DP) No.	Lot 107 DP 28859
4. Certificate of Title / Torrens Numbers	F/I 107/28859
5. Plan of Management (POM) Reference	Plan of Management No. 5 for Sportsgrounds, Parks and General Community Use
6. Land Dedicated Under EP&A Act s.94	Yes
7. Council Resolution Required for s.94 Acquisitions	Nil
8. Acquisition Conditions	Nil
9. Discharges - LGA s.30 Impediments	Yes
10. Current Use	Vacant Land, Drainage, water and sewer main
11. Proposed Use	Vacant Land, Drainage, water and sewer main
12. Current Zone: Wyong Shire Council LEP 2013	RE1 Public Recreation
13. Aerial Image	Included - Attached
14. Zoning Map LEP 2013	Included - Attached
15. Certificate of Title	Can be viewed upon request, the information in the Certificate of Title is contained in this document.
Compliance with DoP Note PN09-003 - Check List	
16. Reason (Overall) for Change of Classifications	The reclassification of Council's community landholdings is in accordance with Council's Property Strategy which is built upon ensuring adequate and well maintained property infrastructure is available for core Council services. A sustainable property portfolio will meet the diverse needs of the community whilst generating an on-going commercial revenue stream for Council which can be reinvested into improved property assets which are aligned with future service delivery needs.
17. Current Classification	Community
18. Proposed New Classification	Operational
19. Specific Reason for Reclassification	Vacant land, Drainage land and water and sewer main
20. Council's Ownership	Yes
21. Council's Interest in the Land	Fee Simple
22. Acquisition Details	Created in Deposited Plan 28859 as Public Garden and Recreation Space
23. Reason for Acquisition	Vacant Land; Drainage, water and sewer
24. Agreements Over the Land	No
25. Identification of Gain or Loss from Reclassification	Nil
26. Identify Asset Management Objectives	Council's Property Strategy sets a framework to ensure existing assets are aligned with service delivery objectives and asset use is optimised to reduce cost and improve efficiency. Any divestment of surplus and non-performing assets will provide Council with additional capital for reinvestment into improved property assets aligned with future service delivery needs.
27. Identify any Agreement for Sale or Lease of Land	No
28. Relevant Plan Making Matters Under EP&A Act	All relevant matters including zoning and current and proposed use are included
29. Copy of Practice Note Department of Planning PN09-003	Included – attached to Planning Proposal.
30. Definition of Public Land Check List	"public land" means any land (including a public reserve) vested in or under the control of the council, but does not include: (a) a public road, or (b) land to which the Crown Lands Act 1989 applies, or (c) a common, or (d) land subject to the Trustees of Schools of Arts Enabling Act 1902, or (e) a regional park under the National Parks and Wildlife Act 1974.
31. Definition of Public Reserve Check List	"public reserve" means: (a) a public park, or

(c) any land dedicated or taken to be dedicated as a public reserve under section 340C or 340D of the Local Government Act 1919, or

(d) any land dedicated or taken to be dedicated under section 49 or 50, or (e) any land vested in the council, and declared to be a public reserve, under section 37AAA of the Crown Lands Consolidation Act 1913, or

(f) any land vested in the council, and declared to be a public reserve, under section 76 of the Crown Lands Act 1989 , or

(g) a Crown reserve that is dedicated or reserved:

(i) for public recreation or for a public cemetery, or

(ii) for a purpose that is declared to be a purpose that falls within the scope of this definition by means of an order published in the Gazette by the Minister administering the Crown Lands Act 1989,

being a Crown reserve in respect of which a council has been appointed as manager of a reserve trust for the reserve or for which no reserve trust has been established, or

(h) land declared to be a public reserve and placed under the control of a council under section 52 of the State Roads Act 1986 , or

(i) land dedicated as a public reserve and placed under the control of a council under section 159 of the Roads Act 1993

Zoning Map 2013 LEP



Aerial Image



Property Demographics	
1. Address of Property	20 Apprentice Dr BERKELEY VALE NSW 2261
2. Land Area (Square Metres)	78030 m2
3. Deposited Plan (DP) No.	Lot 32 DP 1045472
4. Certificate of Title / Torrens Numbers	Folio Identifier 32/1045472
5. Plan of Management (POM) Reference	Nil
6. Land Dedicated Under EP&A Act s.94	No
7. Council Resolution Required for s.94 Acquisitions	Nil
8. Acquisition Conditions	Nil
9. Discharges - LGA s.30 Impediments	Yes
10. Current Use	Vacant Land, Wetland
11. Proposed Use	Vacant Land, Wetland
12. Current Zone: Wyong Shire Council LEP 2013	E2 Environmental Conservation
13. Aerial Image	Included - Attached
14. Zoning Map LEP 2013	Included - Attached
15. Certificate of Title	Can be viewed upon request, the information in the Certificate of Title is contained in this document.
Compliance with DoP Note PN09-003 - Check List	
16. Reason (Overall) for Change of Classifications	The reclassification of Council's community landholdings is in accordance with Council's Property Strategy which is built upon ensuring adequate and well maintained property infrastructure is available for core Council services. A sustainable property portfolio will meet the diverse needs of the community whilst generating an on-going commercial revenue stream for Council which can be reinvested into improved property assets which are aligned with future service delivery needs.
17. Current Classification	Community
18. Proposed New Classification	Operational
19. Specific Reason for Reclassification	Wetland - funcitonal operation of Council
20. Council's Ownership	Yes
21. Council's Interest in the Land	Fee Simple
22. Acquisition Details	Created in Deposited Plan 1045472 as Public Reserve
23. Reason for Acquisition	Wetland
24. Agreements Over the Land	No
25. Identification of Gain or Loss from Reclassification	Nil
26. Identify Asset Management Objectives	Council's Property Strategy sets a framework to ensure existing assets are aligned with service delivery objectives and asset use is optimised to reduce cost and improve efficiency. Any divestment of surplus and non-performing assets will provide Council with additional capital for reinvestment into improved property assets aligned with future service delivery needs.
27. Identify any Agreement for Sale or Lease of Land	No
28. Relevant Plan Making Matters Under EP&A Act	All relevant matters including zoning and current and proposed use are included
29. Copy of Practice Note Department of Planning PN09-003	Included – attached to Planning Proposal.
30. Definition of Public Land Check List	"public land" means any land (including a public reserve) vested in or under the control of the council, but does not include: (a) a public road, or (b) land to which the Crown Lands Act 1989 applies, or (c) a common, or (d) land subject to the Trustees of Schools of Arts Enabling Act 1902, or (e) a regional park under the National Parks and Wildlife Act 1974.
31. Definition of Public Reserve Check List	"public reserve" means: (a) a public park, or (b) any land conveyed or transferred to the council under section 340A of the

Local Government Act 1919 , or

(c) any land dedicated or taken to be dedicated as a public reserve under section 340C or 340D of the Local Government Act 1919 , or

(d) any land dedicated or taken to be dedicated under section 49 or 50, or (e) any land vested in the council, and declared to be a public reserve, under section 37AAA of the Crown Lands Consolidation Act 1913, or

(f) any land vested in the council, and declared to be a public reserve, under section 76 of the Crown Lands Act 1989 , or

(g) a Crown reserve that is dedicated or reserved:

(i) for public recreation or for a public cemetery, or

(ii) for a purpose that is declared to be a purpose that falls within the scope of this definition by means of an order published in the Gazette by the Minister administering the Crown Lands Act 1989,

being a Crown reserve in respect of which a council has been appointed as manager of a reserve trust for the reserve or for which no reserve trust has been established, or

(h) land declared to be a public reserve and placed under the control of a council under section 52 of the State Roads Act 1986 , or

(i) land dedicated as a public reserve and placed under the control of a council under section 159 of the Roads Act 1993



Aerial Image



Property Demographics	
1. Address of Property	2W Tumbi Creek Road BERKELEY VALE NSW 2261
2. Land Area (Square Metres)	1740 m2
3. Deposited Plan (DP) No.	Lot 1 DP 771978
4. Certificate of Title / Torrens Numbers	1/771978
5. Plan of Management (POM) Reference	Nil
6. Land Dedicated Under EP&A Act s.94	No
7. Council Resolution Required for s.94 Acquisitions	Created in a plan of subdivision 771978
8. Acquisition Conditions	Nil
9. Discharges - LGA s.30 Impediments	Yes
10. Current Use	Vacant land
11. Proposed Use	Vacant land
12. Current Zone: Wyong Shire Council LEP 2013	E3 Environmental Management RE1 Public Recreation
13. Aerial Image	Included - Attached
14. Zoning Map LEP 2013	Included - Attached
15. Certificate of Title	Can be viewed upon request, the information in the Certificate of Title is contained in this document.
Compliance with DoP Note PN09-003 - Check List	
16. Reason (Overall) for Change of Classifications	The reclassification of Council's community landholdings is in accordance with Council's Property Strategy which is built upon ensuring adequate and well maintained property infrastructure is available for core Council services. A sustainable property portfolio will meet the diverse needs of the community whilst generating an on-going commercial revenue stream for Council which can be reinvested into improved property assets which are aligned with future service delivery needs.
17. Current Classification	Community
18. Proposed New Classification	Operational
19. Specific Reason for Reclassification	Functional Operations of Council
20. Council's Ownership	Yes
21. Council's Interest in the Land	Fee Simple
22. Acquisition Details	Created in Deposited Plan 771978 as Road Buffer
23. Reason for Acquisition	Road Buffer
24. Agreements Over the Land	No
25. Identification of Gain or Loss from Reclassification	Nil
26. Identify Asset Management Objectives	Council's Property Strategy sets a framework to ensure existing assets are aligned with service delivery objectives and asset use is optimised to reduce cost and improve efficiency. Any divestment of surplus and non-performing assets will provide Council with additional capital for reinvestment into improved property assets aligned with future service delivery needs.
27. Identify any Agreement for Sale or Lease of Land	No
28. Relevant Plan Making Matters Under EP&A Act	All relevant matters including zoning and current and proposed use are included
29. Copy of Practice Note Department of Planning PN09-003	Included – attached to Planning Proposal.
30. Definition of Public Land Check List	 "public land" means any land (including a public reserve) vested in or under the control of the council, but does not include: (a) a public road, or (b) land to which the Crown Lands Act 1989 applies, or (c) a common, or (d) land subject to the Trustees of Schools of Arts Enabling Act 1902, or (e) a regional park under the National Parks and Wildlife Act 1974.
31. Definition of Public Reserve Check List	"public reserve" means: (a) a public park, or

(c) any land dedicated or taken to be dedicated as a public reserve under section 340C or 340D of the Local Government Act 1919, or

(d) any land dedicated or taken to be dedicated under section 49 or 50, or (e) any land vested in the council, and declared to be a public reserve, under section 37AAA of the Crown Lands Consolidation Act 1913, or

(f) any land vested in the council, and declared to be a public reserve, under section 76 of the Crown Lands Act 1989 , or

(g) a Crown reserve that is dedicated or reserved:

(i) for public recreation or for a public cemetery, or

(ii) for a purpose that is declared to be a purpose that falls within the scope of this definition by means of an order published in the Gazette by the Minister administering the Crown Lands Act 1989,

being a Crown reserve in respect of which a council has been appointed as manager of a reserve trust for the reserve or for which no reserve trust has been established, or

(h) land declared to be a public reserve and placed under the control of a council under section 52 of the State Roads Act 1986 , or

(i) land dedicated as a public reserve and placed under the control of a council under section 159 of the Roads Act 1993



Aerial Image



To provide greater flexibility in the management and use of Council's property portfolio, Council is proposing all its 'community' land holdings be classified as 'operational' lands. The legislative requirements set down for the administration of community lands are onerous, restrictive and result in additional cost and resource burden for Council. This additional cost does not translate into improved community or service delivery outcomes but rather curtails Council's capacity to manage its lands efficiently. The reclassification of this land will ensure it can continue to be used and managed for the purpose for which it was acquired, or to enable the lease or disposal of the land. Currently Council has not identified any of the properties for disposal.

Property Demographics	
1. Address of Property	103W Albatross Road BERKELEY VALE NSW 2261
2. Land Area (Square Metres)	21840 m2
3. Deposited Plan (DP) No.	Lot 110 DP 218003
4. Certificate of Title / Torrens Numbers	Folio Identifier 110/218003
5. Plan of Management (POM) Reference	Plan of Management No. 5 for Sportsgrounds, Parks and General Community Use
6. Land Dedicated Under EP&A Act s.94	No
7. Council Resolution Required for s.94 Acquisitions	Nil
8. Acquisition Conditions	Nil
9. Discharges - LGA s.30 Impediments	Yes
10. Current Use	Drainage and water
11. Proposed Use	Drainage and water
12. Current Zone: Wyong Shire Council LEP 2013	E2 Environmental Conservation RE1 Public Recreation
13. Aerial Image	Included - Attached
14. Zoning Map LEP 2013	Included - Attached
15. Certificate of Title	Can be viewed upon request, the information in the Certificate of Title is contained in this document.
Compliance with DoP Note PN09-003 - Check List	
16. Reason (Overall) for Change of Classifications	The reclassification of Council's community landholdings is in accordance with Council's Property Strategy which is built upon ensuring adequate and well maintained property infrastructure is available for core Council services. A sustainable property portfolio will meet the diverse needs of the community whilst generating an on-going commercial revenue stream for Council which can be reinvested into improved property assets which are aligned with future service delivery needs.
17. Current Classification	Community
18. Proposed New Classification	Operational
19. Specific Reason for Reclassification	Functional operations of Council
20. Council's Ownership	Yes
21. Council's Interest in the Land	Fee Simple
22. Acquisition Details	Created in Deposited Plan 218003 as Public Garden and Recreation Space
23. Reason for Acquisition	Drainage
24. Agreements Over the Land	No
25. Identification of Gain or Loss from Reclassification	Nil
26. Identify Asset Management Objectives	Council's Property Strategy sets a framework to ensure existing assets are aligned with service delivery objectives and asset use is optimised to reduce cost and improve efficiency. Any divestment of surplus and non-performing assets will provide Council with additional capital for reinvestment into improved property assets aligned with future service delivery needs.
27. Identify any Agreement for Sale or Lease of Land	No
28. Relevant Plan Making Matters Under EP&A Act	All relevant matters including zoning and current and proposed use are included
29. Copy of Practice Note Department of Planning PN09-003	Included – attached to Planning Proposal.
30. Definition of Public Land Check List	 "public land" means any land (including a public reserve) vested in or under the control of the council, but does not include: (a) a public road, or (b) land to which the Crown Lands Act 1989 applies, or (c) a common, or (d) land subject to the Trustees of Schools of Arts Enabling Act 1902, or (e) a regional park under the National Parks and Wildlife Act 1974.
31. Definition of Public Reserve Check List	"public reserve" means:

31. Definition of Public Reserve Check List

"public reserve" means:

(c) any land dedicated or taken to be dedicated as a public reserve under section 340C or 340D of the Local Government Act 1919, or

(d) any land dedicated or taken to be dedicated under section 49 or 50, or (e) any land vested in the council, and declared to be a public reserve, under section 37AAA of the Crown Lands Consolidation Act 1913, or

(f) any land vested in the council, and declared to be a public reserve, under section 76 of the Crown Lands Act 1989 , or

(g) a Crown reserve that is dedicated or reserved:

(i) for public recreation or for a public cemetery, or

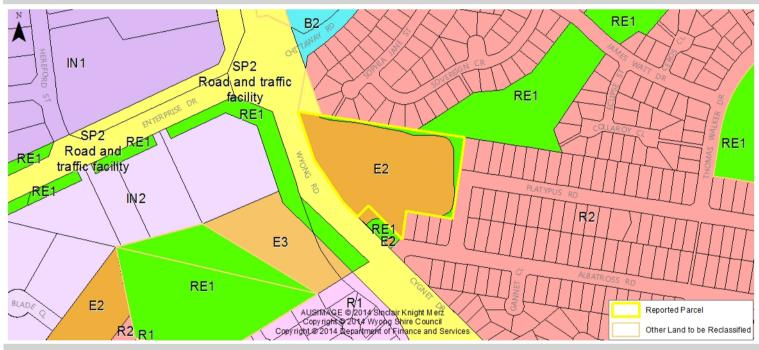
(ii) for a purpose that is declared to be a purpose that falls within the scope of this definition by means of an order published in the Gazette by the Minister administering the Crown Lands Act 1989,

being a Crown reserve in respect of which a council has been appointed as manager of a reserve trust for the reserve or for which no reserve trust has been established, or

(h) land declared to be a public reserve and placed under the control of a council under section 52 of the State Roads Act 1986 , or

(i) land dedicated as a public reserve and placed under the control of a council under section 159 of the Roads Act 1993

Zoning Map 2013 LEP



Aerial Image



Property Demographics	
1. Address of Property	161W Lakedge Avenue BERKELEY VALE NSW 2261
2. Land Area (Square Metres)	866.3 m2
3. Deposited Plan (DP) No.	Lot 9 DP 29311
4. Certificate of Title / Torrens Numbers	Lot 9/29311 being Vol 8094 Fol 144
5. Plan of Management (POM) Reference	Plan of Management No. 5 for Sportsgrounds, Parks and General Community Use
6. Land Dedicated Under EP&A Act s.94	No
7. Council Resolution Required for s.94 Acquisitions	Nil
8. Acquisition Conditions	Nil
9. Discharges - LGA s.30 Impediments	No
10. Current Use	Vacant Land
11. Proposed Use	Vacant Land
12. Current Zone: Wyong Shire Council LEP 2013	RE1 Public Recreation
13. Aerial Image	Included - Attached
14. Zoning Map LEP 2013	Included - Attached
15. Certificate of Title	Can be viewed upon request, the information in the Certificate of Title is contained in this document.
Compliance with DoP Note PN09-003 - Check List	
16. Reason (Overall) for Change of Classifications	The reclassification of Council's community landholdings is in accordance with Council's Property Strategy which is built upon ensuring adequate and well maintained property infrastructure is available for core Council services. A sustainable property portfolio will meet the diverse needs of the community whilst generating an on-going commercial revenue stream for Council which can be reinvested into improved property assets which are aligned with future service delivery needs.
17. Current Classification	Community
18. Proposed New Classification	Operational
19. Specific Reason for Reclassification	Vacant Land
20. Council's Ownership	Yes
21. Council's Interest in the Land	Fee Simple
22. Acquisition Details	Transfer
23. Reason for Acquisition	Vacant Land
24. Agreements Over the Land	No
25. Identification of Gain or Loss from Reclassification	Nil
26. Identify Asset Management Objectives	Council's Property Strategy sets a framework to ensure existing assets are aligned with service delivery objectives and asset use is optimised to reduce cost and improve efficiency. Any divestment of surplus and non-performing assets will provide Council with additional capital for reinvestment into improved property assets aligned with future service delivery needs.
27. Identify any Agreement for Sale or Lease of Land	No
28. Relevant Plan Making Matters Under EP&A Act	All relevant matters including zoning and current and proposed use are included
29. Copy of Practice Note Department of Planning PN09-003	Included – attached to Planning Proposal.
30. Definition of Public Land Check List	 "public land" means any land (including a public reserve) vested in or under the control of the council, but does not include: (a) a public road, or (b) land to which the Crown Lands Act 1989 applies, or (c) a common, or (d) land subject to the Trustees of Schools of Arts Enabling Act 1902, or (e) a regional park under the National Parks and Wildlife Act 1974.
31. Definition of Public Reserve Check List	"public reserve" means: (a) a public park, or

(c) any land dedicated or taken to be dedicated as a public reserve under section 340C or 340D of the Local Government Act 1919, or

(d) any land dedicated or taken to be dedicated under section 49 or 50, or (e) any land vested in the council, and declared to be a public reserve, under section 37AAA of the Crown Lands Consolidation Act 1913, or

(f) any land vested in the council, and declared to be a public reserve, under section 76 of the Crown Lands Act 1989 , or

(g) a Crown reserve that is dedicated or reserved:

(i) for public recreation or for a public cemetery, or

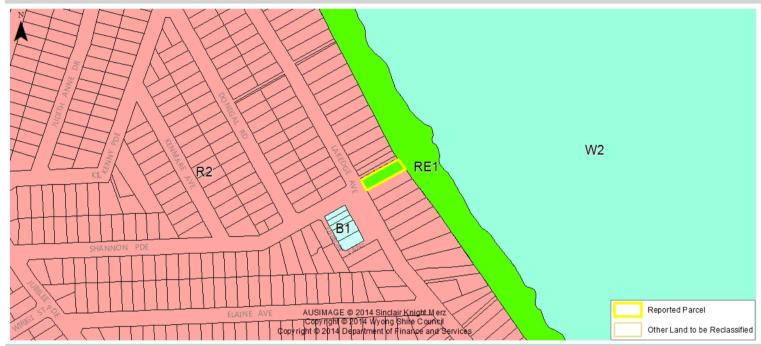
(ii) for a purpose that is declared to be a purpose that falls within the scope of this definition by means of an order published in the Gazette by the Minister administering the Crown Lands Act 1989,

being a Crown reserve in respect of which a council has been appointed as manager of a reserve trust for the reserve or for which no reserve trust has been established, or

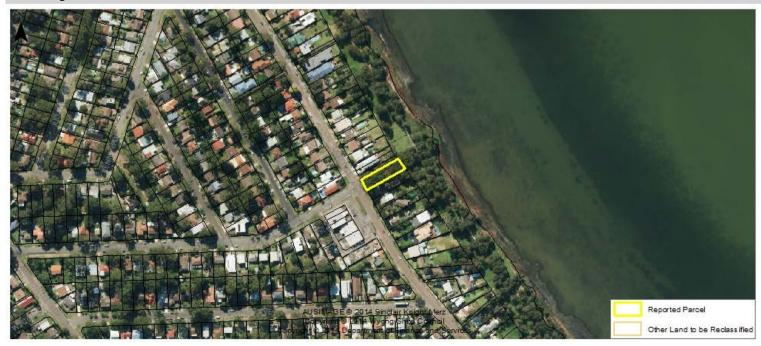
(h) land declared to be a public reserve and placed under the control of a council under section 52 of the State Roads Act 1986 , or

(i) land dedicated as a public reserve and placed under the control of a council under section 159 of the Roads Act 1993

Zoning Map 2013 LEP



Aerial Image



Property Demographics	
1. Address of Property	11W Enterprise Dr BERKELEY VALE NSW 2261
2. Land Area (Square Metres)	4818 m2
3. Deposited Plan (DP) No.	Lot 63 DP 262025
4. Certificate of Title / Torrens Numbers	Lot 63/262025 being Vol 14603 Fol 103
5. Plan of Management (POM) Reference	Plan of Management No. 5 for Sportsgrounds, Parks and General Community Use
6. Land Dedicated Under EP&A Act s.94	No
7. Council Resolution Required for s.94 Acquisitions	Nil
8. Acquisition Conditions	Nil
9. Discharges - LGA s.30 Impediments	Yes
10. Current Use	Road Buffer
11. Proposed Use	Road Buffer
12. Current Zone: Wyong Shire Council LEP 2013	RE1 Public Recreation
13. Aerial Image	Included - Attached
14. Zoning Map LEP 2013	Included - Attached
15. Certificate of Title	Can be viewed upon request, the information in the Certificate of Title is contained in this document.
Compliance with DoP Note PN09-003 - Check List	
16. Reason (Overall) for Change of Classifications	The reclassification of Council's community landholdings is in accordance with Council's Property Strategy which is built upon ensuring adequate and well maintained property infrastructure is available for core Council services. A sustainable property portfolio will meet the diverse needs of the community whilst generating an on-going commercial revenue stream for Council which can be reinvested into improved property assets which are aligned with future service delivery needs.
17. Current Classification	Community
18. Proposed New Classification	Operational
19. Specific Reason for Reclassification	Road Buffer, drainage
20. Council's Ownership	Yes
21. Council's Interest in the Land	Fee Simple
22. Acquisition Details	Transfer
23. Reason for Acquisition	Road Buffer
24. Agreements Over the Land	No
25. Identification of Gain or Loss from Reclassification	Nil
26. Identify Asset Management Objectives	Council's Property Strategy sets a framework to ensure existing assets are aligned with service delivery objectives and asset use is optimised to reduce cost and improve efficiency. Any divestment of surplus and non-performing assets will provide Council with additional capital for reinvestment into improved property assets aligned with future service delivery needs.
27. Identify any Agreement for Sale or Lease of Land	No
28. Relevant Plan Making Matters Under EP&A Act	All relevant matters including zoning and current and proposed use are included
29. Copy of Practice Note Department of Planning PN09-003	Included – attached to Planning Proposal.
30. Definition of Public Land Check List	"public land" means any land (including a public reserve) vested in or under the control of the council, but does not include: (a) a public road, or (b) land to which the Crown Lands Act 1989 applies, or (c) a common, or (d) land subject to the Trustees of Schools of Arts Enabling Act 1902, or (e) a regional park under the National Parks and Wildlife Act 1974.
31. Definition of Public Reserve Check List	"public reserve" means: (a) a public park, or

(c) any land dedicated or taken to be dedicated as a public reserve under section 340C or 340D of the Local Government Act 1919, or

(d) any land dedicated or taken to be dedicated under section 49 or 50, or (e) any land vested in the council, and declared to be a public reserve, under section 37AAA of the Crown Lands Consolidation Act 1913, or

(f) any land vested in the council, and declared to be a public reserve, under section 76 of the Crown Lands Act 1989 , or

(g) a Crown reserve that is dedicated or reserved:

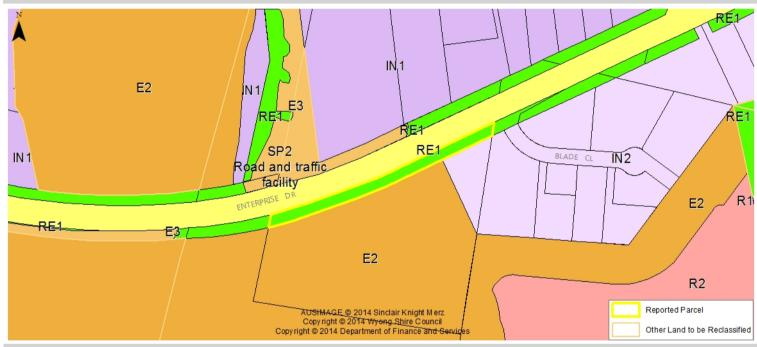
(i) for public recreation or for a public cemetery, or

(ii) for a purpose that is declared to be a purpose that falls within the scope of this definition by means of an order published in the Gazette by the Minister administering the Crown Lands Act 1989,

being a Crown reserve in respect of which a council has been appointed as manager of a reserve trust for the reserve or for which no reserve trust has been established, or

(h) land declared to be a public reserve and placed under the control of a council under section 52 of the State Roads Act 1986 , or

(i) land dedicated as a public reserve and placed under the control of a council under section 159 of the Roads Act 1993



Aerial Image



Property Demographics	
1. Address of Property	14 Hereford Street BERKELEY VALE NSW 2261
2. Land Area (Square Metres)	266.6 m2
3. Deposited Plan (DP) No.	Lot 21 DP 255990
4. Certificate of Title / Torrens Numbers	Lot 21/255990 being Vol 13619 Fol 167
5. Plan of Management (POM) Reference	Plan of Management No. 5 for Sportsgrounds, Parks and General Community Use
6. Land Dedicated Under EP&A Act s.94	Yes
7. Council Resolution Required for s.94 Acquisitions	Nil
8. Acquisition Conditions	Nil
9. Discharges - LGA s.30 Impediments	Yes
10. Current Use	Vacant Land
11. Proposed Use	Vacant Land
12. Current Zone: Wyong Shire Council LEP 2013	IN1 General Industrial
13. Aerial Image	Included - Attached
14. Zoning Map LEP 2013	Included - Attached
15. Certificate of Title	Can be viewed upon request, the information in the Certificate of Title is contained in this document.
Compliance with DoP Note PN09-003 - Check List	
16. Reason (Overall) for Change of Classifications	The reclassification of Council's community landholdings is in accordance with Council's Property Strategy which is built upon ensuring adequate and well maintained property infrastructure is available for core Council services. A sustainable property portfolio will meet the diverse needs of the community whilst generating an on-going commercial revenue stream for Council which can be reinvested into improved property assets which are aligned with future service delivery needs.
17. Current Classification	Community
18. Proposed New Classification	Operational
19. Specific Reason for Reclassification	Vacant Land
20. Council's Ownership	Yes
21. Council's Interest in the Land	Fee Simple
22. Acquisition Details	Created in Deposited Plan 255990 as Public Reserve
23. Reason for Acquisition	Vacant Land - Water utilities
24. Agreements Over the Land	No
25. Identification of Gain or Loss from Reclassification	Nil
26. Identify Asset Management Objectives	Council's Property Strategy sets a framework to ensure existing assets are aligned with service delivery objectives and asset use is optimised to reduce cost and improve efficiency. Any divestment of surplus and non-performing assets will provide Council with additional capital for reinvestment into improved property assets aligned with future service delivery needs.
27. Identify any Agreement for Sale or Lease of Land	No
28. Relevant Plan Making Matters Under EP&A Act	All relevant matters including zoning and current and proposed use are included
29. Copy of Practice Note Department of Planning PN09-003	Included – attached to Planning Proposal.
30. Definition of Public Land Check List	 "public land" means any land (including a public reserve) vested in or under the control of the council, but does not include: (a) a public road, or (b) land to which the Crown Lands Act 1989 applies, or (c) a common, or (d) land subject to the Trustees of Schools of Arts Enabling Act 1902, or (e) a regional park under the National Parks and Wildlife Act 1974.
31. Definition of Public Reserve Check List	"public reserve" means: (a) a public park, or

(b) any land conveyed or transferred to the council under section 340A of the Local Government Act 1919, or

(c) any land dedicated or taken to be dedicated as a public reserve under section 340C or 340D of the Local Government Act 1919, or

(d) any land dedicated or taken to be dedicated under section 49 or 50, or (e) any land vested in the council, and declared to be a public reserve, under section 37AAA of the Crown Lands Consolidation Act 1913, or

(f) any land vested in the council, and declared to be a public reserve, under section 76 of the Crown Lands Act 1989 , or

(g) a Crown reserve that is dedicated or reserved:

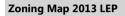
(i) for public recreation or for a public cemetery, or

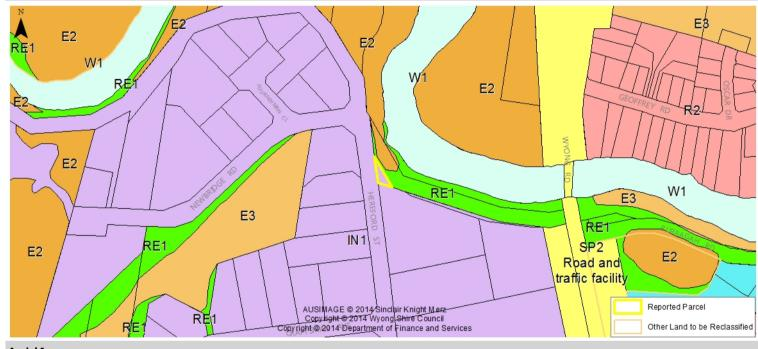
(ii) for a purpose that is declared to be a purpose that falls within the scope of this definition by means of an order published in the Gazette by the Minister administering the Crown Lands Act 1989,

being a Crown reserve in respect of which a council has been appointed as manager of a reserve trust for the reserve or for which no reserve trust has been established, or

(h) land declared to be a public reserve and placed under the control of a council under section 52 of the State Roads Act 1986 , or

(i) land dedicated as a public reserve and placed under the control of a council under section 159 of the Roads Act 1993





Aerial Image



Property Demographics	
1. Address of Property	105 Berkeley Road BERKELEY VALE NSW 2261
2. Land Area (Square Metres)	262700 m2
3. Deposited Plan (DP) No.	Lot 2 DP 615308
4. Certificate of Title / Torrens Numbers	Lot 2/615308 in Folio Identifier 615308
5. Plan of Management (POM) Reference	No
6. Land Dedicated Under EP&A Act s.94	Yes
7. Council Resolution Required for s.94 Acquisitions	Nil
8. Acquisition Conditions	Nil
9. Discharges - LGA s.30 Impediments	Yes
10. Current Use	Vacant Land
11. Proposed Use	Vacant Land
12. Current Zone: Wyong Shire Council LEP 2013	E2 Environmental Conservation
13. Aerial Image	Included - Attached
14. Zoning Map LEP 2013	Included - Attached
15. Certificate of Title	Can be viewed upon request, the information in the Certificate of Title is contained in this document.
Compliance with DoP Note PN09-003 - Check List	
16. Reason (Overall) for Change of Classifications	The reclassification of Council's community landholdings is in accordance with Council's Property Strategy which is built upon ensuring adequate and well maintained property infrastructure is available for core Council services. A sustainable property portfolio will meet the diverse needs of the community whilst generating an on-going commercial revenue stream for Council which can be reinvested into improved property assets which are aligned with future service delivery needs.
17. Current Classification	Community
18. Proposed New Classification	Operational
19. Specific Reason for Reclassification	Vacant Land
20. Council's Ownership	Yes
21. Council's Interest in the Land	Fee Simple
22. Acquisition Details	Created in Deposited Plan 615308 as Public Reserve
23. Reason for Acquisition	Vacant Land
24. Agreements Over the Land	No
25. Identification of Gain or Loss from Reclassification	Nil
26. Identify Asset Management Objectives	Council's Property Strategy sets a framework to ensure existing assets are aligned with service delivery objectives and asset use is optimised to reduce cost and improve efficiency. Any divestment of surplus and non-performing assets will provide Council with additional capital for reinvestment into improved property assets aligned with future service delivery needs.
27. Identify any Agreement for Sale or Lease of Land	No
28. Relevant Plan Making Matters Under EP&A Act	All relevant matters including zoning and current and proposed use are included
29. Copy of Practice Note Department of Planning PN09-003	Included – attached to Planning Proposal.
30. Definition of Public Land Check List	"public land" means any land (including a public reserve) vested in or under the control of the council, but does not include: (a) a public road, or (b) land to which the Crown Lands Act 1989 applies, or (c) a common, or (d) land subject to the Trustees of Schools of Arts Enabling Act 1902, or (e) a regional park under the National Parks and Wildlife Act 1974.
31. Definition of Public Reserve Check List	"public reserve" means: (a) a public park, or (b) any land conveyed or transferred to the council under section 340A of the

Local Government Act 1919, or (c) any land dedicated or taken to be dedicated as a public reserve under

section 340C or 340D of the Local Government Act 1919, or

(d) any land dedicated or taken to be dedicated under section 49 or 50, or (e) any land vested in the council, and declared to be a public reserve, under section 37AAA of the Crown Lands Consolidation Act 1913, or

(f) any land vested in the council, and declared to be a public reserve, under section 76 of the Crown Lands Act 1989, or

(g) a Crown reserve that is dedicated or reserved:

(i) for public recreation or for a public cemetery, or

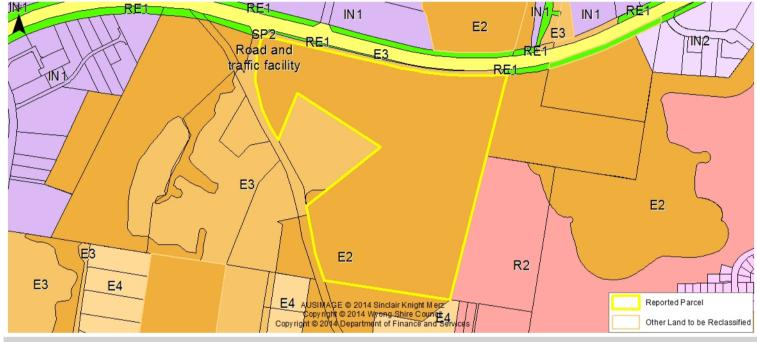
(ii) for a purpose that is declared to be a purpose that falls within the scope of this definition by means of an order published in the Gazette by the Minister administering the Crown Lands Act 1989,

being a Crown reserve in respect of which a council has been appointed as manager of a reserve trust for the reserve or for which no reserve trust has been established, or

(h) land declared to be a public reserve and placed under the control of a council under section 52 of the State Roads Act 1986 , or

(i) land dedicated as a public reserve and placed under the control of a council under section 159 of the Roads Act 1993

Zoning Map 2013 LEP





Property Demographics	
1. Address of Property	10W Enterprise Dr BERKELEY VALE NSW 2261
2. Land Area (Square Metres)	4850 m2
3. Deposited Plan (DP) No.	Lot 59 DP 262025
4. Certificate of Title / Torrens Numbers	Lot 59/262025 in Folio Identifier 59/262025
5. Plan of Management (POM) Reference	Plan of Management No 5 for Sportsgrounds, Parks and General Community Use
6. Land Dedicated Under EP&A Act s.94	No
7. Council Resolution Required for s.94 Acquisitions	Nil
8. Acquisition Conditions	Nil
9. Discharges - LGA s.30 Impediments	No
10. Current Use	Vacant Land Drainage
11. Proposed Use	Vacant Land Drainage
12. Current Zone: Wyong Shire Council LEP 2013	RE1 Public Recreation E3 Environmental Management
13. Aerial Image	Included - Attached
14. Zoning Map LEP 2013	Included - Attached
15. Certificate of Title	Can be viewed upon request, the information in the Certificate of Title is contained in this document.
Compliance with DoP Note PN09-003 - Check List	
16. Reason (Overall) for Change of Classifications	The reclassification of Council's community landholdings is in accordance with Council's Property Strategy which is built upon ensuring adequate and well maintained property infrastructure is available for core Council services. A sustainable property portfolio will meet the diverse needs of the community whilst generating an on-going commercial revenue stream for Council which can be reinvested into improved property assets which are aligned with future service delivery needs.
17. Current Classification	Community
18. Proposed New Classification	Operational
19. Specific Reason for Reclassification	Vacant Land Drainage
20. Council's Ownership	Yes
21. Council's Interest in the Land	Fee Simple
22. Acquisition Details	Transfer
23. Reason for Acquisition	Vacant Land Drainage
24. Agreements Over the Land	No
25. Identification of Gain or Loss from Reclassification	Nil
26. Identify Asset Management Objectives	Council's Property Strategy sets a framework to ensure existing assets are aligned with service delivery objectives and asset use is optimised to reduce cost and improve efficiency. Any divestment of surplus and non-performing assets will provide Council with additional capital for reinvestment into improved property assets aligned with future service delivery needs.
27. Identify any Agreement for Sale or Lease of Land	No
28. Relevant Plan Making Matters Under EP&A Act	All relevant matters including zoning and current and proposed use are included
29. Copy of Practice Note Department of Planning PN09-003	Included – attached to Planning Proposal.
30. Definition of Public Land Check List	 "public land" means any land (including a public reserve) vested in or under the control of the council, but does not include: (a) a public road, or (b) land to which the Crown Lands Act 1989 applies, or (c) a common, or (d) land subject to the Trustees of Schools of Arts Enabling Act 1902, or (e) a regional park under the National Parks and Wildlife Act 1974.
31. Definition of Public Reserve Check List	"public reserve" means: (a) a public park, or

(b) any land conveyed or transferred to the council under section 340A of the Local Government Act 1919 , or

(c) any land dedicated or taken to be dedicated as a public reserve under section 340C or 340D of the Local Government Act 1919, or

(d) any land dedicated or taken to be dedicated under section 49 or 50, or (e) any land vested in the council, and declared to be a public reserve, under section 37AAA of the Crown Lands Consolidation Act 1913, or

(f) any land vested in the council, and declared to be a public reserve, under section 76 of the Crown Lands Act 1989 , or

(g) a Crown reserve that is dedicated or reserved:

(i) for public recreation or for a public cemetery, or

(ii) for a purpose that is declared to be a purpose that falls within the scope of this definition by means of an order published in the Gazette by the Minister administering the Crown Lands Act 1989,

being a Crown reserve in respect of which a council has been appointed as manager of a reserve trust for the reserve or for which no reserve trust has been established, or

(h) land declared to be a public reserve and placed under the control of a council under section 52 of the State Roads Act 1986 , or

(i) land dedicated as a public reserve and placed under the control of a council under section 159 of the Roads Act 1993

Zoning Map 2013 LEP



Aerial Image



To provide greater flexibility in the management and use of Council's property portfolio, Council is proposing all its 'community' land holdings be classified as 'operational' lands. The legislative requirements set down for the administration of community lands are onerous, restrictive and result in additional cost and resource burden for Council. This additional cost does not translate into improved community or service delivery outcomes but rather curtails Council's capacity to manage its lands efficiently. The reclassification of this land will ensure it can continue to be used and managed for the purpose for which it was acquired, or to enable the lease or disposal of the land. Currently Council has not identified any of the properties for disposal.

Property Demographics	
1. Address of Property	291W Lakedge Avenue BERKELEY VALE NSW 2261
2. Land Area (Square Metres)	18003.8 m2
3. Deposited Plan (DP) No.	Lot 315 DP 31935
4. Certificate of Title / Torrens Numbers	Lot 31531035 being Vol 9089 Fol 104
5. Plan of Management (POM) Reference	Plan of Management No. 5 for Sportsgrounds, Parks and General Community Use
6. Land Dedicated Under EP&A Act s.94	No
7. Council Resolution Required for s.94 Acquisitions	Nil
8. Acquisition Conditions	Nil
9. Discharges - LGA s.30 Impediments	Yes
10. Current Use	Drainage and sewer
11. Proposed Use	Drainage and sewer
12. Current Zone: Wyong Shire Council LEP 2013	E3 Environmental Management R2 Low Density Residential RE1 Public Recreation
13. Aerial Image	Included - Attached
14. Zoning Map LEP 2013	Included - Attached
15. Certificate of Title	Can be viewed upon request, the information in the Certificate of Title is contained in this document.
Compliance with DoP Note PN09-003 - Check List	
16. Reason (Overall) for Change of Classifications	The reclassification of Council's community landholdings is in accordance with Council's Property Strategy which is built upon ensuring adequate and well maintained property infrastructure is available for core Council services. A sustainable property portfolio will meet the diverse needs of the community whilst generating an on-going commercial revenue stream for Council which can be reinvested into improved property assets which are aligned with future service delivery needs.
17. Current Classification	Community
18. Proposed New Classification	Operational
19. Specific Reason for Reclassification	Functional operations of Council
20. Council's Ownership	Yes
21. Council's Interest in the Land	Fee Simple
22. Acquisition Details	Created in Deposited Plan 31935 as Public Garden and Recreation Space
23. Reason for Acquisition	General Community Use, Infrastructure
24. Agreements Over the Land	No
25. Identification of Gain or Loss from Reclassification	Nil
26. Identify Asset Management Objectives	Council's Property Strategy sets a framework to ensure existing assets are aligned with service delivery objectives and asset use is optimised to reduce cost and improve efficiency. Any divestment of surplus and non-performing assets will provide Council with additional capital for reinvestment into improved property assets aligned with future service delivery needs.
27. Identify any Agreement for Sale or Lease of Land	No
28. Relevant Plan Making Matters Under EP&A Act	All relevant matters including zoning and current and proposed use are included
29. Copy of Practice Note Department of Planning PN09-003	Included – attached to Planning Proposal.
30. Definition of Public Land Check List	 "public land" means any land (including a public reserve) vested in or under the control of the council, but does not include: (a) a public road, or (b) land to which the Crown Lands Act 1989 applies, or (c) a common, or (d) land subject to the Trustees of Schools of Arts Enabling Act 1902, or (e) a regional park under the National Parks and Wildlife Act 1974.

31. Definition of Public Reserve Check List "public reserve" means: (a) a public park, or (b) any land conveyed or transferred to the council under section 340A of the Local Government Act 1919, or (c) any land dedicated or taken to be dedicated as a public reserve under section 340C or 340D of the Local Government Act 1919, or (d) any land dedicated or taken to be dedicated under section 49 or 50, or (e) any land vested in the council, and declared to be a public reserve, under section 37AAA of the Crown Lands Consolidation Act 1913, or (f) any land vested in the council, and declared to be a public reserve, under section 76 of the Crown Lands Act 1989, or (g) a Crown reserve that is dedicated or reserved: (i) for public recreation or for a public cemetery, or (ii) for a purpose that is declared to be a purpose that falls within the scope of this definition by means of an order published in the Gazette by the Minister administering the Crown Lands Act 1989, being a Crown reserve in respect of which a council has been appointed as manager of a reserve trust for the reserve or for which no reserve trust has been established, or (h) land declared to be a public reserve and placed under the control of a council under section 52 of the State Roads Act 1986, or (i) land dedicated as a public reserve and placed under the control of a council under section 159 of the Roads Act 1993 Zoning Map 2013 LEP





Property Demographics	
1. Address of Property	117W Lakedge Avenue BERKELEY VALE NSW 2261
2. Land Area (Square Metres)	847.3 m2
3. Deposited Plan (DP) No.	Lot 409 DP 28395
4. Certificate of Title / Torrens Numbers	Lot 409/28395 being Vol 7683 Fol 208
5. Plan of Management (POM) Reference	Plan of Management No. 5 for Sportsgrounds, Parks and General Community Use
6. Land Dedicated Under EP&A Act s.94	No
7. Council Resolution Required for s.94 Acquisitions	Nil
8. Acquisition Conditions	Nil
9. Discharges - LGA s.30 Impediments	No
10. Current Use	Vacant land, pathway
11. Proposed Use	Vacant land, pathway
12. Current Zone: Wyong Shire Council LEP 2013	RE1 Public Recreation
13. Aerial Image	Included - Attached
14. Zoning Map LEP 2013	Included - Attached
15. Certificate of Title	Can be viewed upon request, the information in the Certificate of Title is contained in this document.
Compliance with DoP Note PN09-003 - Check List	
16. Reason (Overall) for Change of Classifications	The reclassification of Council's community landholdings is in accordance with Council's Property Strategy which is built upon ensuring adequate and well maintained property infrastructure is available for core Council services. A sustainable property portfolio will meet the diverse needs of the community whilst generating an on-going commercial revenue stream for Council which can be reinvested into improved property assets which are aligned with future service delivery needs.
17. Current Classification	Community
18. Proposed New Classification	Operational
19. Specific Reason for Reclassification	Vacant land, pathway
20. Council's Ownership	Yes
21. Council's Interest in the Land	Fee Simple
22. Acquisition Details	Transfer
23. Reason for Acquisition	Vacant Land
24. Agreements Over the Land	No
25. Identification of Gain or Loss from Reclassification	Nil
26. Identify Asset Management Objectives	Council's Property Strategy sets a framework to ensure existing assets are aligned with service delivery objectives and asset use is optimised to reduce cost and improve efficiency. Any divestment of surplus and non-performing assets will provide Council with additional capital for reinvestment into improved property assets aligned with future service delivery needs.
27. Identify any Agreement for Sale or Lease of Land	No
28. Relevant Plan Making Matters Under EP&A Act	All relevant matters including zoning and current and proposed use are included
29. Copy of Practice Note Department of Planning PN09-003	Included – attached to Planning Proposal.
30. Definition of Public Land Check List	 "public land" means any land (including a public reserve) vested in or under the control of the council, but does not include: (a) a public road, or (b) land to which the Crown Lands Act 1989 applies, or (c) a common, or (d) land subject to the Trustees of Schools of Arts Enabling Act 1902, or (e) a regional park under the National Parks and Wildlife Act 1974.
31. Definition of Public Reserve Check List	"public reserve" means: (a) a public park, or

(b) any land conveyed or transferred to the council under section 340A of the Local Government Act 1919 , or

(c) any land dedicated or taken to be dedicated as a public reserve under section 340C or 340D of the Local Government Act 1919, or

(d) any land dedicated or taken to be dedicated under section 49 or 50, or (e) any land vested in the council, and declared to be a public reserve, under section 37AAA of the Crown Lands Consolidation Act 1913, or

(f) any land vested in the council, and declared to be a public reserve, under section 76 of the Crown Lands Act 1989 , or

(g) a Crown reserve that is dedicated or reserved:

(i) for public recreation or for a public cemetery, or

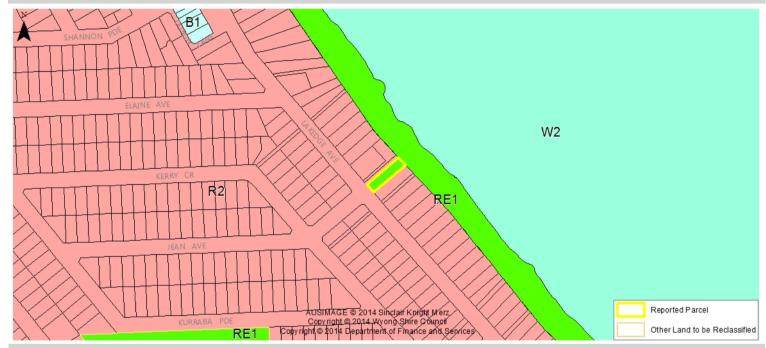
(ii) for a purpose that is declared to be a purpose that falls within the scope of this definition by means of an order published in the Gazette by the Minister administering the Crown Lands Act 1989,

being a Crown reserve in respect of which a council has been appointed as manager of a reserve trust for the reserve or for which no reserve trust has been established, or

(h) land declared to be a public reserve and placed under the control of a council under section 52 of the State Roads Act 1986 , or

(i) land dedicated as a public reserve and placed under the control of a council under section 159 of the Roads Act 1993

Zoning Map 2013 LEP



Aerial Image



To provide greater flexibility in the management and use of Council's property portfolio, Council is proposing all its 'community' land holdings be classified as 'operational' lands. The legislative requirements set down for the administration of community lands are onerous, restrictive and result in additional cost and resource burden for Council. This additional cost does not translate into improved community or service delivery outcomes but rather curtails Council's capacity to manage its lands efficiently. The reclassification of this land will ensure it can continue to be used and managed for the purpose for which it was acquired, or to enable the lease or disposal of the land. Currently Council has not identified any of the properties for disposal.

Property Demographics	
1. Address of Property	10 Lachlan Place BERKELEY VALE NSW 2261
2. Land Area (Square Metres)	3187 m2
3. Deposited Plan (DP) No.	Lot 24 DP 869735
4. Certificate of Title / Torrens Numbers	Folio Identifier 24/869735
5. Plan of Management (POM) Reference	Plan of Management No. 10 - Natural Areas
6. Land Dedicated Under EP&A Act s.94	No
7. Council Resolution Required for s.94 Acquisitions	Nil
8. Acquisition Conditions	Nil
9. Discharges - LGA s.30 Impediments	No
10. Current Use	Vacant land
11. Proposed Use	Vacant land
12. Current Zone: Wyong Shire Council LEP 2013	E2 Environmental Conservation R2 Low Density Residential RE1 Public Recreation
13. Aerial Image	Included - Attached
14. Zoning Map LEP 2013	Included - Attached
15. Certificate of Title	Can be viewed upon request, the information in the Certificate of Title is contained in this document.
Compliance with DoP Note PN09-003 - Check List	
16. Reason (Overall) for Change of Classifications	The reclassification of Council's community landholdings is in accordance with Council's Property Strategy which is built upon ensuring adequate and well maintained property infrastructure is available for core Council services. A sustainable property portfolio will meet the diverse needs of the community whilst generating an on-going commercial revenue stream for Council which can be reinvested into improved property assets which are aligned with future service delivery needs.
17. Current Classification	Community
18. Proposed New Classification	Operational
19. Specific Reason for Reclassification	Functional operations of Council
20. Council's Ownership	Yes
21. Council's Interest in the Land	Fee Simple
22. Acquisition Details	Transfer
23. Reason for Acquisition	Vacant land
24. Agreements Over the Land	No
25. Identification of Gain or Loss from Reclassification	Nil
26. Identify Asset Management Objectives	Council's Property Strategy sets a framework to ensure existing assets are aligned with service delivery objectives and asset use is optimised to reduce cost and improve efficiency. Any divestment of surplus and non-performing assets will provide Council with additional capital for reinvestment into improved property assets aligned with future service delivery needs.
27. Identify any Agreement for Sale or Lease of Land	No
28. Relevant Plan Making Matters Under EP&A Act	All relevant matters including zoning and current and proposed use are included
29. Copy of Practice Note Department of Planning PN09-003	Included – attached to Planning Proposal.
30. Definition of Public Land Check List	 "public land" means any land (including a public reserve) vested in or under the control of the council, but does not include: (a) a public road, or (b) land to which the Crown Lands Act 1989 applies, or (c) a common, or (d) land subject to the Trustees of Schools of Arts Enabling Act 1902, or (e) a regional park under the National Parks and Wildlife Act 1974.
31 Definition of Public Reserve Check List	"nublic reserve" means:

31. Definition of Public Reserve Check List

"public reserve" means:

(a) a public park, or(b) any land conveyed or transferred to the council under section 340A of the Local Government Act 1919, or

(c) any land dedicated or taken to be dedicated as a public reserve under section 340C or 340D of the Local Government Act 1919 , or

(d) any land dedicated or taken to be dedicated under section 49 or 50, or (e) any land vested in the council, and declared to be a public reserve, under section 37AAA of the Crown Lands Consolidation Act 1913, or

(f) any land vested in the council, and declared to be a public reserve, under section 76 of the Crown Lands Act 1989 , or

(g) a Crown reserve that is dedicated or reserved:

(i) for public recreation or for a public cemetery, or

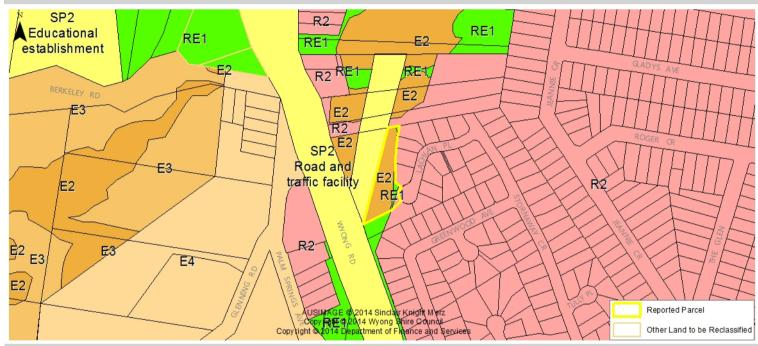
(ii) for a purpose that is declared to be a purpose that falls within the scope of this definition by means of an order published in the Gazette by the Minister administering the Crown Lands Act 1989,

being a Crown reserve in respect of which a council has been appointed as manager of a reserve trust for the reserve or for which no reserve trust has been established, or

(h) land declared to be a public reserve and placed under the control of a council under section 52 of the State Roads Act 1986 , or

(i) land dedicated as a public reserve and placed under the control of a council under section 159 of the Roads Act 1993

Zoning Map 2013 LEP



Aerial Image



Property Demographics	
1. Address of Property	10W The Crescent BLUE BAY NSW 2261
2. Land Area (Square Metres)	1871.7 m2
3. Deposited Plan (DP) No.	Lot 41 DP 17915
4. Certificate of Title / Torrens Numbers	Lot 41 in Folio Identifer 41/17915
5. Plan of Management (POM) Reference	Plan of Management No. 5 for Sportsgrounds, Parks and General Community Use
6. Land Dedicated Under EP&A Act s.94	No
7. Council Resolution Required for s.94 Acquisitions	Nil
8. Acquisition Conditions	Nil
9. Discharges - LGA s.30 Impediments	No
10. Current Use	Small Park, drainage
11. Proposed Use	Small Park, drainage
12. Current Zone: Wyong Shire Council LEP 2013	RE1 Public Recreation
13. Aerial Image	Included - Attached
14. Zoning Map LEP 2013	Included - Attached
15. Certificate of Title	Can be viewed upon request, the information in the Certificate of Title is contained in this document.
Compliance with DoP Note PN09-003 - Check List	
16. Reason (Overall) for Change of Classifications	The reclassification of Council's community landholdings is in accordance with Council's Property Strategy which is built upon ensuring adequate and well maintained property infrastructure is available for core Council services. A sustainable property portfolio will meet the diverse needs of the community whilst generating an on-going commercial revenue stream for Council which can be reinvested into improved property assets which are aligned with future service delivery needs.
17. Current Classification	Community
18. Proposed New Classification	Operational
19. Specific Reason for Reclassification	Small Park - drainage
20. Council's Ownership	Yes
21. Council's Interest in the Land	Fee Simple
22. Acquisition Details	Transfer
23. Reason for Acquisition	Vacant Land
24. Agreements Over the Land	No
25. Identification of Gain or Loss from Reclassification	Nil
26. Identify Asset Management Objectives	Council's Property Strategy sets a framework to ensure existing assets are aligned with service delivery objectives and asset use is optimised to reduce cost and improve efficiency. Any divestment of surplus and non-performing assets will provide Council with additional capital for reinvestment into improved property assets aligned with future service delivery needs.
27. Identify any Agreement for Sale or Lease of Land	No
28. Relevant Plan Making Matters Under EP&A Act	All relevant matters including zoning and current and proposed use are included
29. Copy of Practice Note Department of Planning PN09-003	Included – attached to Planning Proposal.
30. Definition of Public Land Check List	 "public land" means any land (including a public reserve) vested in or under the control of the council, but does not include: (a) a public road, or (b) land to which the Crown Lands Act 1989 applies, or (c) a common, or (d) land subject to the Trustees of Schools of Arts Enabling Act 1902, or (e) a regional park under the National Parks and Wildlife Act 1974.
31. Definition of Public Reserve Check List	"public reserve" means: (a) a public park, or

(b) any land conveyed or transferred to the council under section 340A of the Local Government Act 1919 , or

(c) any land dedicated or taken to be dedicated as a public reserve under section 340C or 340D of the Local Government Act 1919, or

(d) any land dedicated or taken to be dedicated under section 49 or 50, or (e) any land vested in the council, and declared to be a public reserve, under section 37AAA of the Crown Lands Consolidation Act 1913, or

(f) any land vested in the council, and declared to be a public reserve, under section 76 of the Crown Lands Act 1989 , or

(g) a Crown reserve that is dedicated or reserved:

(i) for public recreation or for a public cemetery, or

(ii) for a purpose that is declared to be a purpose that falls within the scope of this definition by means of an order published in the Gazette by the Minister administering the Crown Lands Act 1989,

being a Crown reserve in respect of which a council has been appointed as manager of a reserve trust for the reserve or for which no reserve trust has been established, or

(h) land declared to be a public reserve and placed under the control of a council under section 52 of the State Roads Act 1986 , or

(i) land dedicated as a public reserve and placed under the control of a council under section 159 of the Roads Act 1993

Zoning Map 2013 LEP





To provide greater flexibility in the management and use of Council's property portfolio, Council is proposing all its 'community' land holdings be classified as 'operational' lands. The legislative requirements set down for the administration of community lands are onerous, restrictive and result in additional cost and resource burden for Council. This additional cost does not translate into improved community or service delivery outcomes but rather curtails Council's capacity to manage its lands efficiently. The reclassification of this land will ensure it can continue to be used and managed for the purpose for which it was acquired, or to enable the lease or disposal of the land. Currently Council has not identified any of the properties for disposal.

Property Demographics	
1. Address of Property	166W Birdwood Dr BLUE HAVEN NSW 2262
2. Land Area (Square Metres)	55450 m2
3. Deposited Plan (DP) No.	LT 202 DP 218002 - P.G.& R.S. SEC 340A LGA RESTRIC ON TRANSFER SEC 272 CROWN LNDS CONS ACT
4. Certificate of Title / Torrens Numbers	Volume 9535 Folio 10
5. Plan of Management (POM) Reference	Plan of Management Natural Areas No 10
6. Land Dedicated Under EP&A Act s.94	No
7. Council Resolution Required for s.94 Acquisitions	Created in a plan of subdivision 218002 as Public Reserve
8. Acquisition Conditions	Nil
9. Discharges - LGA s.30 Impediments	Yes
10. Current Use	Wetlands
11. Proposed Use	Wetlands
12. Current Zone: Wyong Shire Council LEP 2013	E2 Environmental Conservation R2 Low Density Residential
13. Aerial Image	Included - Attached
14. Zoning Map LEP 2013	Included - Attached
15. Certificate of Title	Can be viewed upon request, the information in the Certificate of Title is contained in this document.
Compliance with DoP Note PN09-003 - Check List	
16. Reason (Overall) for Change of Classifications	The reclassification of Council's community landholdings is in accordance with Council's Property Strategy which is built upon ensuring adequate and well maintained property infrastructure is available for core Council services. A sustainable property portfolio will meet the diverse needs of the community whilst generating an on-going commercial revenue stream for Council which can be reinvested into improved property assets which are aligned with future service delivery needs.
17. Current Classification	Community
18. Proposed New Classification	Operational
19. Specific Reason for Reclassification	Functional Operations of Council
20. Council's Ownership	Yes
21. Council's Interest in the Land	Fee Simple
22. Acquisition Details	Created in Deposited Plan 218002 as Public Reserve
23. Reason for Acquisition	Wetlands
24. Agreements Over the Land	No
25. Identification of Gain or Loss from Reclassification	Nil
26. Identify Asset Management Objectives	Council's Property Strategy sets a framework to ensure existing assets are aligned with service delivery objectives and asset use is optimised to reduce cost and improve efficiency. Any divestment of surplus and non-performing assets will provide Council with additional capital for reinvestment into improved property assets aligned with future service delivery needs.
27. Identify any Agreement for Sale or Lease of Land	No
28. Relevant Plan Making Matters Under EP&A Act	All relevant matters including zoning and current and proposed use are included
29. Copy of Practice Note Department of Planning PN09-003	Included – attached to Planning Proposal.
30. Definition of Public Land Check List	"public land" means any land (including a public reserve) vested in or under the control of the council, but does not include: (a) a public road, or (b) land to which the Crown Lands Act 1989 applies, or (c) a common, or (d) land subject to the Trustees of Schools of Arts Enabling Act 1902, or (e) a regional park under the National Parks and Wildlife Act 1974.
31. Definition of Public Reserve Check List	"public reserve" means:

31. Definition of Public Reserve Check List

"public reserve" means:

(a) a public park, or (b) any land conveyed or transferred to the council under section 340A of the Local Government Act 1919, or (c) any land dedicated or taken to be dedicated as a public reserve under section 340C or 340D of the Local Government Act 1919, or (d) any land dedicated or taken to be dedicated under section 49 or 50, or (e) any land vested in the council, and declared to be a public reserve, under section 37AAA of the Crown Lands Consolidation Act 1913, or (f) any land vested in the council, and declared to be a public reserve, under section 76 of the Crown Lands Act 1989, or (g) a Crown reserve that is dedicated or reserved: (i) for public recreation or for a public cemetery, or (ii) for a purpose that is declared to be a purpose that falls within the scope of this definition by means of an order published in the Gazette by the Minister administering the Crown Lands Act 1989, being a Crown reserve in respect of which a council has been appointed as manager of a reserve trust for the reserve or for which no reserve trust has been established, or (h) land declared to be a public reserve and placed under the control of a council under section 52 of the State Roads Act 1986, or (i) land dedicated as a public reserve and placed under the control of a council

under section 159 of the Roads Act 1993

Zoning Map 2013 LEP





Property Demographics	
1. Address of Property	10 Marsden Road BLUE HAVEN NSW 2262
2. Land Area (Square Metres)	1913 m2
3. Deposited Plan (DP) No.	Lot 527 DP 1010192
4. Certificate of Title / Torrens Numbers	527/1010192
5. Plan of Management (POM) Reference	Plan of Management No 5 Community Use
6. Land Dedicated Under EP&A Act s.94	No
7. Council Resolution Required for s.94 Acquisitions	Created in a plan of subdivision 1010192 as Public Reserve
8. Acquisition Conditions	Nil
9. Discharges - LGA s.30 Impediments	Yes
10. Current Use	Public Reserve
11. Proposed Use	Public Reserve
12. Current Zone: Wyong Shire Council LEP 2013	R1 General Residential
13. Aerial Image	Included - Attached
14. Zoning Map LEP 2013	Included - Attached
15. Certificate of Title	Can be viewed upon request, the information in the Certificate of Title is contained in this document.
Compliance with DoP Note PN09-003 - Check List	
16. Reason (Overall) for Change of Classifications	The reclassification of Council's community landholdings is in accordance with Council's Property Strategy which is built upon ensuring adequate and well maintained property infrastructure is available for core Council services. A sustainable property portfolio will meet the diverse needs of the community whilst generating an on-going commercial revenue stream for Council which can be reinvested into improved property assets which are aligned with future service delivery needs.
17. Current Classification	Community
18. Proposed New Classification	Operational
19. Specific Reason for Reclassification	Functional Operations of Council
20. Council's Ownership	Yes
21. Council's Interest in the Land	Fee Simple
22. Acquisition Details	Created in Deposited Plan of subdivision 1010192 as Public Reserve
23. Reason for Acquisition	Public Reserve
24. Agreements Over the Land	No
25. Identification of Gain or Loss from Reclassification	Nil
26. Identify Asset Management Objectives	Council's Property Strategy sets a framework to ensure existing assets are aligned with service delivery objectives and asset use is optimised to reduce cost and improve efficiency. Any divestment of surplus and non-performing assets will provide Council with additional capital for reinvestment into improved property assets aligned with future service delivery needs.
27. Identify any Agreement for Sale or Lease of Land	No
28. Relevant Plan Making Matters Under EP&A Act	All relevant matters including zoning and current and proposed use are included
29. Copy of Practice Note Department of Planning PN09-003	Included – attached to Planning Proposal.
30. Definition of Public Land Check List	"public land" means any land (including a public reserve) vested in or under the control of the council, but does not include: (a) a public road, or (b) land to which the Crown Lands Act 1989 applies, or (c) a common, or (d) land subject to the Trustees of Schools of Arts Enabling Act 1902, or (e) a regional park under the National Parks and Wildlife Act 1974.
31. Definition of Public Reserve Check List	"public reserve" means: (a) a public park, or

(b) any land conveyed or transferred to the council under section 340A of the Local Government Act 1919 , or

(c) any land dedicated or taken to be dedicated as a public reserve under section 340C or 340D of the Local Government Act 1919, or

(d) any land dedicated or taken to be dedicated under section 49 or 50, or (e) any land vested in the council, and declared to be a public reserve, under section 37AAA of the Crown Lands Consolidation Act 1913, or

(f) any land vested in the council, and declared to be a public reserve, under section 76 of the Crown Lands Act 1989 , or

(g) a Crown reserve that is dedicated or reserved:

(i) for public recreation or for a public cemetery, or

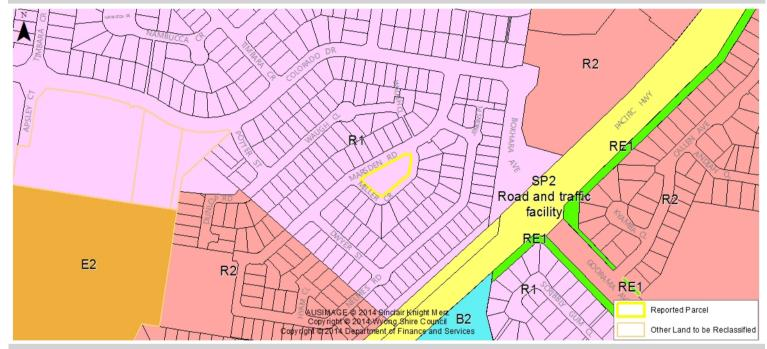
(ii) for a purpose that is declared to be a purpose that falls within the scope of this definition by means of an order published in the Gazette by the Minister administering the Crown Lands Act 1989,

being a Crown reserve in respect of which a council has been appointed as manager of a reserve trust for the reserve or for which no reserve trust has been established, or

(h) land declared to be a public reserve and placed under the control of a council under section 52 of the State Roads Act 1986 , or

(i) land dedicated as a public reserve and placed under the control of a council under section 159 of the Roads Act 1993

Zoning Map 2013 LEP



Aerial Image



To provide greater flexibility in the management and use of Council's property portfolio, Council is proposing all its 'community' land holdings be classified as 'operational' lands. The legislative requirements set down for the administration of community lands are onerous, restrictive and result in additional cost and resource burden for Council. This additional cost does not translate into improved community or service delivery outcomes but rather curtails Council's capacity to manage its lands efficiently. The reclassification of this land will ensure it can continue to be used and managed for the purpose for which it was acquired, or to enable the lease or disposal of the land. Currently Council has not identified any of the properties for disposal.

Property Demographics	
1. Address of Property	14W Colorado Dr BLUE HAVEN NSW 2262
2. Land Area (Square Metres)	435.4 m2
3. Deposited Plan (DP) No.	Lot 2099 DP 849946
4. Certificate of Title / Torrens Numbers	Folio Identifier 2099/849946
5. Plan of Management (POM) Reference	Plan of Management No. 5 for Sportsgrounds, Parks and General Community Use
6. Land Dedicated Under EP&A Act s.94	No
7. Council Resolution Required for s.94 Acquisitions	Nil
8. Acquisition Conditions	Nil
9. Discharges - LGA s.30 Impediments	Yes
10. Current Use	Park
11. Proposed Use	Park
12. Current Zone: Wyong Shire Council LEP 2013	R1 General Residential
13. Aerial Image	Included - Attached
14. Zoning Map LEP 2013	Included - Attached
15. Certificate of Title	Can be viewed upon request, the information in the Certificate of Title is contained in this document.
Compliance with DoP Note PN09-003 - Check List	
16. Reason (Overall) for Change of Classifications	The reclassification of Council's community landholdings is in accordance with Council's Property Strategy which is built upon ensuring adequate and well maintained property infrastructure is available for core Council services. A sustainable property portfolio will meet the diverse needs of the community whilst generating an on-going commercial revenue stream for Council which can be reinvested into improved property assets which are aligned with future service delivery needs.
17. Current Classification	Community
18. Proposed New Classification	Operational
19. Specific Reason for Reclassification	Functional operations of Council
20. Council's Ownership	Yes
21. Council's Interest in the Land	Fee Simple
22. Acquisition Details	Created in Deposited Plan 849946 as Public Reserve
23. Reason for Acquisition	Park
24. Agreements Over the Land	No
25. Identification of Gain or Loss from Reclassification	Nil
26. Identify Asset Management Objectives	Council's Property Strategy sets a framework to ensure existing assets are aligned with service delivery objectives and asset use is optimised to reduce cost and improve efficiency. Any divestment of surplus and non-performing assets will provide Council with additional capital for reinvestment into improved property assets aligned with future service delivery needs.
27. Identify any Agreement for Sale or Lease of Land	No
28. Relevant Plan Making Matters Under EP&A Act	All relevant matters including zoning and current and proposed use are included
29. Copy of Practice Note Department of Planning PN09-003	Included – attached to Planning Proposal.
30. Definition of Public Land Check List	 "public land" means any land (including a public reserve) vested in or under the control of the council, but does not include: (a) a public road, or (b) land to which the Crown Lands Act 1989 applies, or (c) a common, or (d) land subject to the Trustees of Schools of Arts Enabling Act 1902, or (e) a regional park under the National Parks and Wildlife Act 1974.
31. Definition of Public Reserve Check List	"public reserve" means:

31. Definition of Public Reserve Check List

"public reserve" means:

(a) a public park, or (b) any land conveyed or transferred to the council under section 340A of the

Local Government Act 1919, or (c) any land dedicated or taken to be dedicated as a public reserve under

section 340C or 340D of the Local Government Act 1919, or

(d) any land dedicated or taken to be dedicated under section 49 or 50, or (e) any land vested in the council, and declared to be a public reserve, under section 37AAA of the Crown Lands Consolidation Act 1913, or

(f) any land vested in the council, and declared to be a public reserve, under section 76 of the Crown Lands Act 1989 , or

(g) a Crown reserve that is dedicated or reserved:

(i) for public recreation or for a public cemetery, or

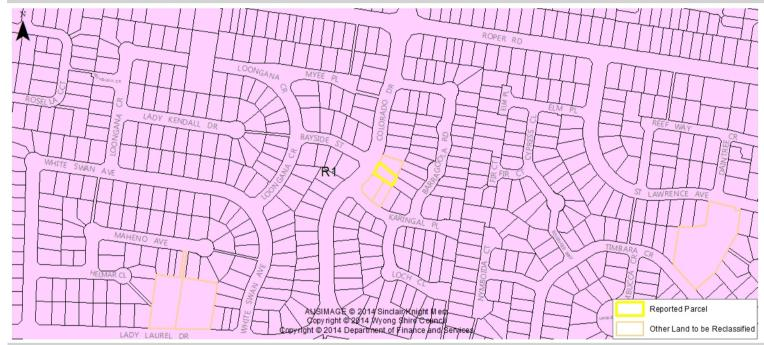
(ii) for a purpose that is declared to be a purpose that falls within the scope of this definition by means of an order published in the Gazette by the Minister administering the Crown Lands Act 1989,

being a Crown reserve in respect of which a council has been appointed as manager of a reserve trust for the reserve or for which no reserve trust has been established, or

(h) land declared to be a public reserve and placed under the control of a council under section 52 of the State Roads Act 1986 , or

(i) land dedicated as a public reserve and placed under the control of a council under section 159 of the Roads Act 1993

Zoning Map 2013 LEP





Property Demographics	
1. Address of Property	14W Colorado Dr BLUE HAVEN NSW 2262
2. Land Area (Square Metres)	458.7 m2
3. Deposited Plan (DP) No.	Lot 2100 DP 849946
4. Certificate of Title / Torrens Numbers	Folio Identifier 2100/849946
5. Plan of Management (POM) Reference	Plan of Management No. 5 for Sportsgrounds, Parks and General Community Use
6. Land Dedicated Under EP&A Act s.94	No
7. Council Resolution Required for s.94 Acquisitions	Nil
8. Acquisition Conditions	Nil
9. Discharges - LGA s.30 Impediments	Yes
10. Current Use	Park
11. Proposed Use	Park
12. Current Zone: Wyong Shire Council LEP 2013	R1 General Residential
13. Aerial Image	Included - Attached
14. Zoning Map LEP 2013	Included - Attached
15. Certificate of Title	Can be viewed upon request, the information in the Certificate of Title is contained in this document.
Compliance with DoP Note PN09-003 - Check List	
16. Reason (Overall) for Change of Classifications	The reclassification of Council's community landholdings is in accordance with Council's Property Strategy which is built upon ensuring adequate and well maintained property infrastructure is available for core Council services. A sustainable property portfolio will meet the diverse needs of the community whilst generating an on-going commercial revenue stream for Council which can be reinvested into improved property assets which are aligned with future service delivery needs.
17. Current Classification	Community
18. Proposed New Classification	Operational
19. Specific Reason for Reclassification	Functional operations of Council
20. Council's Ownership	Yes
21. Council's Interest in the Land	Fee Simple
22. Acquisition Details	Created in Deposited Plan 849946 as Public Reserve
23. Reason for Acquisition	Park
24. Agreements Over the Land	No
25. Identification of Gain or Loss from Reclassification	Nil
26. Identify Asset Management Objectives	Council's Property Strategy sets a framework to ensure existing assets are aligned with service delivery objectives and asset use is optimised to reduce cost and improve efficiency. Any divestment of surplus and non-performing assets will provide Council with additional capital for reinvestment into improved property assets aligned with future service delivery needs.
27. Identify any Agreement for Sale or Lease of Land	No
28. Relevant Plan Making Matters Under EP&A Act	All relevant matters including zoning and current and proposed use are included
29. Copy of Practice Note Department of Planning PN09-003	Included – attached to Planning Proposal.
30. Definition of Public Land Check List	"public land" means any land (including a public reserve) vested in or under the control of the council, but does not include: (a) a public road, or (b) land to which the Crown Lands Act 1989 applies, or (c) a common, or (d) land subject to the Trustees of Schools of Arts Enabling Act 1902, or (e) a regional park under the National Parks and Wildlife Act 1974.
31. Definition of Public Reserve Check List	"public reserve" means:

(a) a public park, or(b) any land conveyed or transferred to the council under section 340A of the Local Government Act 1919, or

(c) any land dedicated or taken to be dedicated as a public reserve under section 340C or 340D of the Local Government Act 1919 , or

(d) any land dedicated or taken to be dedicated under section 49 or 50, or (e) any land vested in the council, and declared to be a public reserve, under section 37AAA of the Crown Lands Consolidation Act 1913, or

(f) any land vested in the council, and declared to be a public reserve, under section 76 of the Crown Lands Act 1989 , or

(g) a Crown reserve that is dedicated or reserved:

(i) for public recreation or for a public cemetery, or

(ii) for a purpose that is declared to be a purpose that falls within the scope of this definition by means of an order published in the Gazette by the Minister administering the Crown Lands Act 1989,

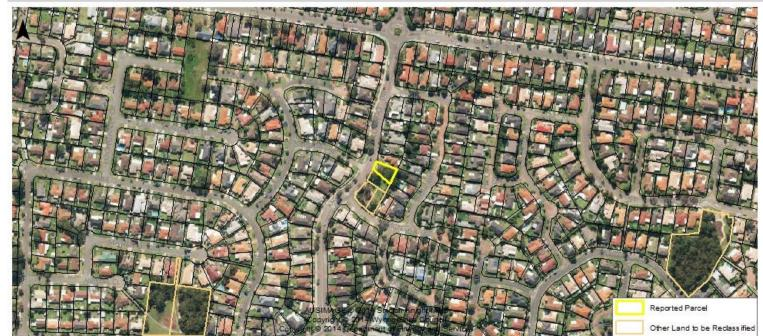
being a Crown reserve in respect of which a council has been appointed as manager of a reserve trust for the reserve or for which no reserve trust has been established, or

(h) land declared to be a public reserve and placed under the control of a council under section 52 of the State Roads Act 1986 , or

(i) land dedicated as a public reserve and placed under the control of a council under section 159 of the Roads Act 1993

Zoning Map 2013 LEP

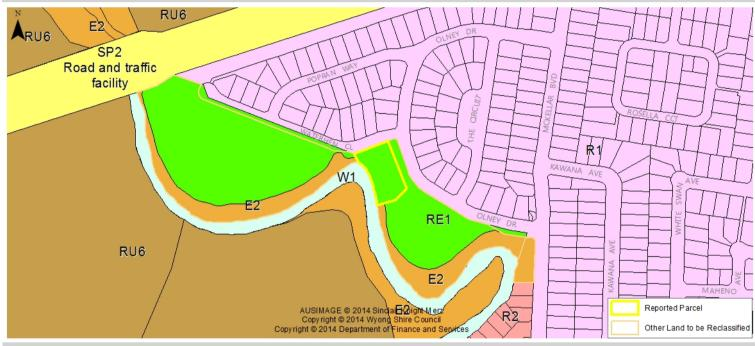




Property Demographics	
1. Address of Property	Bamayi Reserve 14 Waterhen Close BLUE HAVEN NSW 2262
2. Land Area (Square Metres)	3024 m2
3. Deposited Plan (DP) No.	Lot 3 DP 815400
4. Certificate of Title / Torrens Numbers	Folio Identifier 3/815400
5. Plan of Management (POM) Reference	Plan of Management No. 5 for Sportsgrounds, Parks and General Community Use
6. Land Dedicated Under EP&A Act s.94	No
7. Council Resolution Required for s.94 Acquisitions	Nil
8. Acquisition Conditions	Nil
9. Discharges - LGA s.30 Impediments	No
10. Current Use	Park
11. Proposed Use	Park
12. Current Zone: Wyong Shire Council LEP 2013	RE1 Public Recreation
13. Aerial Image	Included - Attached
14. Zoning Map LEP 2013	Included - Attached
15. Certificate of Title	Can be viewed upon request, the information in the Certificate of Title is contained in this document.
Compliance with DoP Note PN09-003 - Check List	
16. Reason (Overall) for Change of Classifications	The reclassification of Council's community landholdings is in accordance with Council's Property Strategy which is built upon ensuring adequate and well maintained property infrastructure is available for core Council services. A sustainable property portfolio will meet the diverse needs of the community whilst generating an on-going commercial revenue stream for Council which can be reinvested into improved property assets which are aligned with future service delivery needs.
17. Current Classification	Community
18. Proposed New Classification	Operational
19. Specific Reason for Reclassification	Functional operations of Council
20. Council's Ownership	Yes
21. Council's Interest in the Land	Fee Simple
22. Acquisition Details	Transfer
23. Reason for Acquisition	Park
24. Agreements Over the Land	No
25. Identification of Gain or Loss from Reclassification	Nil
26. Identify Asset Management Objectives	Council's Property Strategy sets a framework to ensure existing assets are aligned with service delivery objectives and asset use is optimised to reduce cost and improve efficiency. Any divestment of surplus and non-performing assets will provide Council with additional capital for reinvestment into improved property assets aligned with future service delivery needs.
27. Identify any Agreement for Sale or Lease of Land	No
28. Relevant Plan Making Matters Under EP&A Act	All relevant matters including zoning and current and proposed use are included
29. Copy of Practice Note Department of Planning PN09-003	Included – attached to Planning Proposal.
30. Definition of Public Land Check List	 "public land" means any land (including a public reserve) vested in or under the control of the council, but does not include: (a) a public road, or (b) land to which the Crown Lands Act 1989 applies, or (c) a common, or (d) land subject to the Trustees of Schools of Arts Enabling Act 1902, or (e) a regional park under the National Parks and Wildlife Act 1974.

31. Definition of Public Reserve Check List "public reserve" means: (a) a public park, or (b) any land conveyed or transferred to the council under section 340A of the Local Government Act 1919, or (c) any land dedicated or taken to be dedicated as a public reserve under section 340C or 340D of the Local Government Act 1919, or (d) any land dedicated or taken to be dedicated under section 49 or 50, or (e) any land vested in the council, and declared to be a public reserve, under section 37AAA of the Crown Lands Consolidation Act 1913, or (f) any land vested in the council, and declared to be a public reserve, under section 76 of the Crown Lands Act 1989, or (g) a Crown reserve that is dedicated or reserved: (i) for public recreation or for a public cemetery, or (ii) for a purpose that is declared to be a purpose that falls within the scope of this definition by means of an order published in the Gazette by the Minister administering the Crown Lands Act 1989, being a Crown reserve in respect of which a council has been appointed as manager of a reserve trust for the reserve or for which no reserve trust has been established, or (h) land declared to be a public reserve and placed under the control of a council under section 52 of the State Roads Act 1986, or (i) land dedicated as a public reserve and placed under the control of a council under section 159 of the Roads Act 1993

Zoning Map 2013 LEP



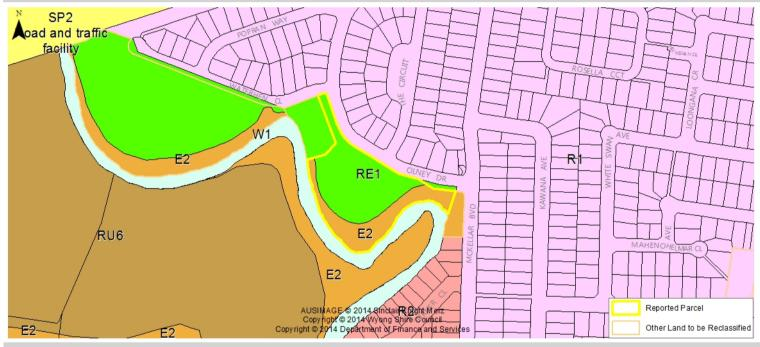
Aerial Image



Property Demographics	
1. Address of Property	Bamayi Reserve 33W Olney Dr BLUE HAVEN NSW 2262
2. Land Area (Square Metres)	14800 m2
3. Deposited Plan (DP) No.	Lot 995 DP 1035659
4. Certificate of Title / Torrens Numbers	Folio Identifier 995/1035659
5. Plan of Management (POM) Reference	Plan of Management No. 5 for Sportsgrounds, Parks and General Community Use
6. Land Dedicated Under EP&A Act s.94	No
7. Council Resolution Required for s.94 Acquisitions	Nil
8. Acquisition Conditions	Nil
9. Discharges - LGA s.30 Impediments	No
10. Current Use	Park, drainage and sewer
11. Proposed Use	Park, drainage and sewer
12. Current Zone: Wyong Shire Council LEP 2013	E2 Environmental Conservation RE1 Public Recreation
13. Aerial Image	Included - Attached
14. Zoning Map LEP 2013	Included - Attached
15. Certificate of Title	Can be viewed upon request, the information in the Certificate of Title is contained in this document.
Compliance with DoP Note PN09-003 - Check List	
16. Reason (Overall) for Change of Classifications	The reclassification of Council's community landholdings is in accordance with Council's Property Strategy which is built upon ensuring adequate and well maintained property infrastructure is available for core Council services. A sustainable property portfolio will meet the diverse needs of the community whilst generating an on-going commercial revenue stream for Council which can be reinvested into improved property assets which are aligned with future service delivery needs.
17. Current Classification	Community
18. Proposed New Classification	Operational
19. Specific Reason for Reclassification	Functional operations of Council
20. Council's Ownership	Yes
21. Council's Interest in the Land	Fee Simple
22. Acquisition Details	Transfer
23. Reason for Acquisition	Public Recreation
24. Agreements Over the Land	No
25. Identification of Gain or Loss from Reclassification	Nil
26. Identify Asset Management Objectives	Council's Property Strategy sets a framework to ensure existing assets are aligned with service delivery objectives and asset use is optimised to reduce cost and improve efficiency. Any divestment of surplus and non-performing assets will provide Council with additional capital for reinvestment into improved property assets aligned with future service delivery needs.
27. Identify any Agreement for Sale or Lease of Land	No
28. Relevant Plan Making Matters Under EP&A Act	All relevant matters including zoning and current and proposed use are included
29. Copy of Practice Note Department of Planning PN09-003	Included – attached to Planning Proposal.
30. Definition of Public Land Check List	 "public land" means any land (including a public reserve) vested in or under the control of the council, but does not include: (a) a public road, or (b) land to which the Crown Lands Act 1989 applies, or (c) a common, or (d) land subject to the Trustees of Schools of Arts Enabling Act 1902, or (e) a regional park under the National Parks and Wildlife Act 1974.

31. Definition of Public Reserve Check List "public reserve" means: (a) a public park, or (b) any land conveyed or transferred to the council under section 340A of the Local Government Act 1919, or (c) any land dedicated or taken to be dedicated as a public reserve under section 340C or 340D of the Local Government Act 1919, or (d) any land dedicated or taken to be dedicated under section 49 or 50, or (e) any land vested in the council, and declared to be a public reserve, under section 37AAA of the Crown Lands Consolidation Act 1913, or (f) any land vested in the council, and declared to be a public reserve, under section 76 of the Crown Lands Act 1989, or (g) a Crown reserve that is dedicated or reserved: (i) for public recreation or for a public cemetery, or (ii) for a purpose that is declared to be a purpose that falls within the scope of this definition by means of an order published in the Gazette by the Minister administering the Crown Lands Act 1989, being a Crown reserve in respect of which a council has been appointed as manager of a reserve trust for the reserve or for which no reserve trust has been established, or (h) land declared to be a public reserve and placed under the control of a council under section 52 of the State Roads Act 1986, or (i) land dedicated as a public reserve and placed under the control of a council under section 159 of the Roads Act 1993

Zoning Map 2013 LEP



Aerial Image



Property Demographics	
1. Address of Property	18 Lady Laurel Dr BLUE HAVEN NSW 2262
2. Land Area (Square Metres)	2998 m2
3. Deposited Plan (DP) No.	Lot 3011 DP 849947
4. Certificate of Title / Torrens Numbers	F/I 3011/849947
5. Plan of Management (POM) Reference	Plan of Management No. 5 for Sportsgrounds, Parks and General Community Use
6. Land Dedicated Under EP&A Act s.94	Yes
7. Council Resolution Required for s.94 Acquisitions	Nil
8. Acquisition Conditions	Nil
9. Discharges - LGA s.30 Impediments	Yes
10. Current Use	Park
11. Proposed Use	Park
12. Current Zone: Wyong Shire Council LEP 2013	R1 General Residential
13. Aerial Image	Included - Attached
14. Zoning Map LEP 2013	Included - Attached
15. Certificate of Title	Can be viewed upon request, the information in the Certificate of Title is contained in this document.
Compliance with DoP Note PN09-003 - Check List	
16. Reason (Overall) for Change of Classifications	The reclassification of Council's community landholdings is in accordance with Council's Property Strategy which is built upon ensuring adequate and well maintained property infrastructure is available for core Council services. A sustainable property portfolio will meet the diverse needs of the community whilst generating an on-going commercial revenue stream for Council which can be reinvested into improved property assets which are aligned with future service delivery needs.
17. Current Classification	Community
18. Proposed New Classification	Operational
19. Specific Reason for Reclassification	Small Park
20. Council's Ownership	Yes
21. Council's Interest in the Land	Fee Simple
22. Acquisition Details	Created in Deposited Plan 849947 as Public Reserve
23. Reason for Acquisition	Vacant Land
24. Agreements Over the Land	No
25. Identification of Gain or Loss from Reclassification	Nil
26. Identify Asset Management Objectives	Council's Property Strategy sets a framework to ensure existing assets are aligned with service delivery objectives and asset use is optimised to reduce cost and improve efficiency. Any divestment of surplus and non-performing assets will provide Council with additional capital for reinvestment into improved property assets aligned with future service delivery needs.
27. Identify any Agreement for Sale or Lease of Land	No
28. Relevant Plan Making Matters Under EP&A Act	All relevant matters including zoning and current and proposed use are included
29. Copy of Practice Note Department of Planning PN09-003	Included – attached to Planning Proposal.
30. Definition of Public Land Check List	 "public land" means any land (including a public reserve) vested in or under the control of the council, but does not include: (a) a public road, or (b) land to which the Crown Lands Act 1989 applies, or (c) a common, or (d) land subject to the Trustees of Schools of Arts Enabling Act 1902, or (e) a regional park under the National Parks and Wildlife Act 1974.
31. Definition of Public Reserve Check List	"public reserve" means: (a) a public park, or

(b) any land conveyed or transferred to the council under section 340A of the Local Government Act 1919 , or

(c) any land dedicated or taken to be dedicated as a public reserve under section 340C or 340D of the Local Government Act 1919, or

(d) any land dedicated or taken to be dedicated under section 49 or 50, or (e) any land vested in the council, and declared to be a public reserve, under section 37AAA of the Crown Lands Consolidation Act 1913, or

(f) any land vested in the council, and declared to be a public reserve, under section 76 of the Crown Lands Act 1989 , or

(g) a Crown reserve that is dedicated or reserved:

(i) for public recreation or for a public cemetery, or

(ii) for a purpose that is declared to be a purpose that falls within the scope of this definition by means of an order published in the Gazette by the Minister administering the Crown Lands Act 1989,

being a Crown reserve in respect of which a council has been appointed as manager of a reserve trust for the reserve or for which no reserve trust has been established, or

(h) land declared to be a public reserve and placed under the control of a council under section 52 of the State Roads Act 1986 , or

(i) land dedicated as a public reserve and placed under the control of a council under section 159 of the Roads Act 1993

Zoning Map 2013 LEP



